

International Yacht Club

P.O. Box 75339 RPO White Rock Surrey, BC V4A 0B1 Canada Region: Northern Inland Waters BC Canada



Club Information

<u>Commodore</u> Norm Root slvrnblkraiders@hotmail.com 604 897 1167

Club Contact Phone: Port Captain Bruce Blandy 778-580 5952 Email: iycbc.ca@gmail.com WEB page: https://www.iycbc.ca

Local Area

Laundry: Yes Restaurants: Restaurants, bars, groceries, & hardware in Blaine, WA.

Transportation:

Local Marine Services

Name: Blaine Marine Services/Walsh Marine Services Phone: Pump-Out: Yes Fuel: Yes Haul-Out: Yes

VHF Channel: 68

Chandlery: Yes

Other Information: Vessel repair facilities at marina. Chandlery, mechanical + electrical repairs in Blaine, WA.

Moorage

Moorage is with: Marina

GPS: 48° 59.50' N 122° 45.90' W

Location: Drayton Harbor - Semiahmoo Bay - Blaine Marina is the first entrance to port and is marked by a red triangle.

Dockage: 190' total - for 3 boats

Restricted Dates:

Boater's Contact: Roland

Contact Phone: 360-647-6176

Time Limit: 2 separate / month

Rafting: Not Allowed

Terms: If entering from Canada, clear customs at Pt Roberts. Vessels entering Canada customs clearance is avail at the White Rock pier in Semiahmoo Bay.

Facility Comments:

Power: 30A

WiFi:

Water on dock: Yes

Restrooms Yes

Showers: Yes

Alternative Mooring Options: Anchorage

Alternative Mooring Notes: anchorage in Bay between break water and Semiahmoo Resort. Exposed to SE and SW winds.



Burrard Yacht Club

10 Gostick Place North Vancouver, BC V7M 3G3 Canada

Region: Vancouver Area BC Canada



Club Information

Commodore Frank Mogridge Club Contact Phone: 604-988-0817 Email: info@burrardyachtclub.com WEB page: https://www.burrardyachtclub.com

<u>Club House</u> Hours: Monday - Friday 8:30 - 4:30 Comments:

Local Area

Laundry: Yes

Restaurants: Within walking distance - restaurants & shopping malls.

Transportation: Local buses & Seabus to Vancouver.

Local Marine Services

Name: Phone: Pump-Out: No Fuel: Yes Haul-Out: Yes VHF Channel: none monitored Chandlery: Yes Other Information: Fuel barge 1 km south of club.

Moorage

Moorage is with: Yacht Club GPS: 49° 18.648' N 123° 05.457' W

Location: North Vancouver - West of Mosquito Creek Marina. Reciprocal privilegesdo not extend to BYC outstations.

Dockage: Assigned to vacant slips.

Restricted Dates:

Boater's Contact: James Nelson

Contact Phone: 604-988-0817 ext. #2

Time Limit: 24 hours free (\$1/ft after) 7 night maximum per year (unless approval of staff captain).

Rafting: Not Allowed

Terms: Report to Clubhouse/workshop after tied up.

Facility Comments: Key for gate/facilities. Phone (local calls free), Ice, Garbage & trading library.

Power: 30A

WiFi: Yes

Water on dock: Yes

Restrooms Yes

Showers: Yes

Alternative Mooring Options: Marina

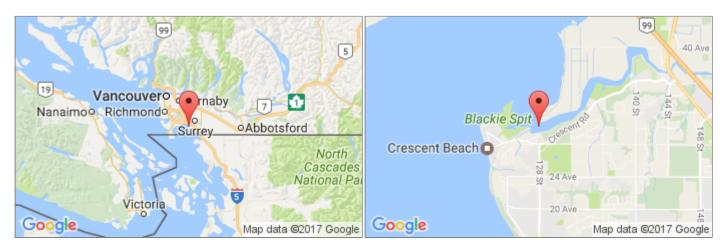
Alternative Mooring Notes: usually have plenty of slips available



Crescent Beach Yacht Club

Region: Vancouver Area BC Canada

12555 Crescent Road South Surrey, BC V4A 2V4 Canada



Club Information

Commodore Oscar Kristoff 604-538-9559

Club Contact Phone: 604-538-9559 Email: cbycevents@gmail.com

WEB page: https://www.cbyc.info

<u>Club House</u> Hours: Clubhouse is above marina store Comments: Open Thurs. - Sun. (aft. - evening)

Local Area

Laundry: Yes Restaurants: Restaurant & Store within 15 min. walk Transportation: BC Transit. Go online to get schedule

Local Marine Services

Name: Phone: Pump-Out: Yes Fuel: Yes Haul-Out: Yes VHF Channel: 66 Chandlery: Yes Other Information: On-site marine repairs also available.

Moorage

Moorage is with: Marina

GPS: 49° 03.417' N 122° 52.051' W

Location: Bridge 69 need to open for passage - Contact bridge operator on VHF 66 or give 3 blasts on horn. Can also phone 604-538-3233

Dockage: Members' vacant slips.

Restricted Dates:

Boater's Contact:

Contact Phone: 604-538-9666

Time Limit: 2 nights free

Rafting: Not Allowed

Terms: Dockmaster assigns slips. Can clear customs at gas dock first.

Facility Comments: Contact clubhouse for Wi Fi password.

Power: 15A,20A

WiFi: Yes

Water on dock: Yes

Restrooms Yes

Showers: Yes

Alternative Mooring Options: None

Alternative Mooring Notes:



Deas Island Yacht Club

Region: Vancouver Area BC Canada

15083 Spenser Court Surrey, BC V3S 5Z8 Canada



Club Information

Commodore Rick Roberts rkroberts@shaw.ca Club Contact Phone: Email: diyc@shaw.ca WEB page: https://www.deasislandyachtclub.com

Local Area

Laundry: No Restaurants: 20% off River House Restaurant & Pub Transportation: Taxi

Local Marine Services

Name: Phone: Pump-Out: Yes Fuel: Yes Haul-Out: Yes VHF Channel: none monitored Chandlery: Yes Other Information: Haul-out and Chandlery are near.

Moorage

Moorage is with: Marina

GPS: 49° 06.922' N 123° 03.807' W

Location: Delta - When approaching our marina you will pass Captains Cove Marina and then pass underneath the George Massey Tunnel Bridge. Heights are limited so taller vessels should check the tide charts.

Dockage: Over 100' of year round moorage for reciprocal guests. Additional moorage may be available.

Restricted Dates:

Boater's Contact: Walter Greene (Marina Manager)

Contact Phone: 604-940-4496 or 619-8408

Time Limit: 2 nights free of charge per year. Longer stays will be subject to normal marina rates. Maximum 5 days per month.

Rafting:

Terms: Heights limited - approx. 14' (see DIYC Website or Yachting Destination website for more details).

Facility Comments: Restrooms are in River House Restaurant

Power: 15A,30A

WiFi: Yes

Water on dock: Yes

Restrooms Yes

Showers: No

Alternative Mooring Options: Marina

Alternative Mooring Notes: Rafting not recommended.



False Creek Yacht Club

Region: Vancouver Area BC Canada

1661 Granville Street — 1661 Granville Street - 3rd floor Vancouver, BC V6Z 1N3 Canada



Club Information

Commodore

Gerry Prefontaine

commodore@fcyc.com

Club Contact

Phone: 604-682-3292 ext 123

Email: fcyc@fcyc.com

WEB page: https://www.fcyc.com

Club House

Hours: Wed-Fri. (hours vary). Bar & lounge with full meals. **Comments:** -Club Lounge on 3rd floor of nearby building -Free wireless internet in lounge.

Local Area

Laundry: Yes Restaurants: Nearby Transportation: Nearby

Local Marine Services

Name: nearby on Granville Island

Phone:

Pump-Out: Yes

Fuel: Yes

Haul-Out: Yes

VHF Channel: 66A

Chandlery: Yes

Other Information: -Haul-out, fuel and chandlery nearby. -Pump-out \$ at FCYC dock.

Moorage

Moorage is with: Yacht Club

GPS: 49 ° 16.40' N 123 ° 08.30' W

Location: North side of False Creek. Check-in @ Vancouver Boating Welcome Centre under Granville St Bridge.

Dockage: Depends on available vacant member slips, and subject to maximum three (3) reciprocal boats in the Marina concurrently.

Restricted Dates: Sailpast

Boater's Contact: dock master

Contact Phone: 604-648 2628

Time Limit: -Free 1 night per season (May to September). -Availability depending on vacant FCYC members' slips at time of arrival, and subject to maximum three (3) reciprocals in the Marina at any one time. -

Rafting: Not Allowed

Terms: Reservations are not allowed. Check availability on arrival.

Facility Comments: -\$100 key deposit. -Wireless internet available on the dock. -Free WIFi available in the lounge -Make use of club lounge facilities on 3rd floor of nearby building

Power: 15A,30A

WiFi: Yes

Water on dock: Yes

Restrooms Yes

Showers: Yes

Alternative Mooring Options: Anchorage

Alternative Mooring Notes: Anchor nearby in False Creek. Register with the Welcome Centre to obtain permit before anchoring.

Ladner Yacht Club



5011 River Road West Delta, BC V4K 1S7 Canada

Region: Vancouver Area BC Canada



Club Information

Commodore Dave Williams D WMAUI Club Contact Phone: 604-946-4056 (office) Email: ladneryachtclub@telus.net WEB page: https://ladneryachtclub.ca

<u>Club House</u> Hours: Comments: Members Only Access

Local Area

Laundry: No

Restaurants: Short walk to restaurants, pubs, & shopping centers. Groceries in Ladner. Near wildlife reserve + scenic walk along dykes. Great 2-hour kayak/dinghy loop.

Transportation: Everything is within walking distance.

Local Marine Services

Name: captains cove merina Phone: Pump-Out: Yes Fuel: Yes Haul-Out: Yes VHF Channel: none monitored Chandlery: Yes

Other Information: City of Delta pump-out, Napa Autoparts, & Lordco Autoparts. Also Ladner Harbour Machine Shop & Ladner Village Hardware. Launching Ramp.

Moorage

Moorage is with: Yacht Club GPS: 49° 05.716' N 123° 05.057' W

Location: Ladner/Delta on the South Arm of the Fraser River. 10 miles East of Sand Heads Lighthouse.

Dockage: Vacant members' slips. 50' max. length.

Restricted Dates:

Boater's Contact: Caretaker

Contact Phone: 604-946-4056 (office)

Time Limit: 48 hours free - \$.50/ft after for max of 1 week stay.

Rafting: Allowed

Terms: 5 foot depth at 0 Tide. Prefer no rafting, but OK if no other space available.

Facility Comments: Dumpster. Water on docks Spring, Summer & Fall. No water in winter.

Power: 30A

WiFi: Yes

Water on dock: Yes

Restrooms Yes

Showers: No

Alternative Mooring Options: None

Alternative Mooring Notes:



Royal City Yacht Club

P.O. Box #330 — 104 - 1015 Columbia Street New Westminster, BC V3M 6V3 Canada **Region:** Vancouver Area BC Canada



Club Information

<u>Commodore</u> Mark Garland MLGarland@telus.net 604-525-2724

<u>Club Contact</u> Phone: 6045252724 Mark Garland Email: MLGarland@telus.net WEB page: <u>https://http://royalcityyachtclub.com/</u>

Local Area

Laundry: Yes

Restaurants: Rusty Anchor Pub. Short dinghy ride to town Ladner on Fraser R. Visit Reifel Bird Sactuary & historic Ladner. Shopping & liquor 1 - 2 miles away.

Transportation: Delta taxi 604-943-1111

Local Marine Services

Name: Phone: Pump-Out: Yes Fuel: Yes Haul-Out: Yes VHF Channel: 66A Chandlery: Yes Other Information: Full Service Marina with marine technician available.

Moorage

Moorage is with: Marina GPS: 49° 06.869' N 123° 04.618 W Location: South Arm of the Fraser River - 9 miles from ocean - On Deas Slough. In Delta - in community of Ladner. Dockage: 100' - max vessel length 60' **Restricted Dates:** Boater's Contact: Grace Bukowsky - General Mgr. Contact Phone: 604-946-1244 (ext 0) Time Limit: 24 hours - 2 days/year. Rafting: Not Allowed Terms: Call in advance. Dockside depth 10'. Facility Comments: Phone available Power: 30A WiFi: Yes Water on dock: Yes Restrooms Yes Showers: Yes Alternative Mooring Options: Anchorage Alternative Mooring Notes: Usually lots of reciprocal

space available.

Royal Vancouver Yacht Club - Coal Harbour

Region: Vancouver Area BC Canada

3811 Point Grey Road Vancouver, BC V6R 1B3 Canada



Club Information

Commodore John Robertson commodore@royalvan.com Club Contact Phone: 604-688-4578 Email: reception@royalvan.com WEB page: https://www.royalvan.com

Local Area

Laundry: No

Restaurants: Breakfast, Lunch, Snacks at Mermaid Inn 8:30 - 4 pm daily.

Transportation: Taxi. Trolley bus through park in summer.

Local Marine Services

Name: Phone: Pump-Out: Yes Fuel: Yes Haul-Out: Yes VHF Channel: 66A Chandlery: Yes

Other Information: 1 km to fuel. Pump-out after 4 pm. Haul out in False Creek. Marine Stores near.

Moorage

Moorage is with: Yacht Club

GPS: 49° 17.70' N 123° 07.85' W

Location: Call on way in for slip assignment - Moorage is very limited.

Dockage: As available - Assigned by Dockmaster.

Restricted Dates:

Boater's Contact: Marcus D'Aubin

Contact Phone: 604-688-4578

Time Limit: 2 nights/year. Additional at \$1/ft/night. Please Note: Reciprocal moorage is NOT available at outstations.

Rafting: Allowed

Terms: Call on way in for slip Assignment. Moorage is limited. Coal Harbour is preferred moorage.

Facility Comments: Ice, Garbage, & Phone. Daily services fee \$5.

Power: 30A,50A

WiFi: No

Water on dock: Yes

Restrooms Yes

Showers: Yes

Alternative Mooring Options: Marina

Alternative Mooring Notes: Rafting allowed in certain situations if not blocking other boats.



Royal Vancouver Yacht Club - Jericho

Region: Vancouver Area BC Canada

3811 Point Grey Road Vancouver, BC V6R 1B3 Canada



Club Information

Commodore

John Robertson

commodore@royalvan.com

Club Contact

Phone: 604-224-1344 Carmen Derricott

Email: reception@royalvan.com

WEB page: https://www.royalvan.com

Club House

Hours: 9 am-10 pm (7 days/wk) Comments: Marine Lounge: Full food & beverage service; jacket & tie required. Mon - Sat 11:30 am-9:30 pm. Sun. 12 noon-9 pm.

Local Area

Laundry: No

Restaurants: Model Room / Star & Dragon: neat sailing attire. Star & Dragon Breakfast: Sat & Sun 8:30 - 11:30 am.

Transportation: Public bus, taxi

Local Marine Services

Name:

Phone:

Pump-Out: Yes

Fuel: Yes

Haul-Out: Yes

VHF Channel: 66A

Chandlery: Yes

Other Information: 5 kms to fuel. Haul-Out at False Creek. Marine stores near.

Moorage

Moorage is with: Yacht Club

GPS: 49° 16.513' N 123° 11.143' W

Location: Clear customs (concrete dock - NE corner). Then call for slip assignment.

Dockage: Slips & lineal moorage as available.

Restricted Dates:

Boater's Contact: Mark Montrose

Contact Phone: 604-224-1033

Time Limit: 2 nights/year - \$5 daily utility fee. Additional days \$1/ft/night. Reciprocal moorage not available at outstations.

Rafting: Not Allowed

Terms: Call ahead. Reciprocal moorage is very limited.

Facility Comments: Ice, Garbage, & Phone. Daily services fee \$5. Green Marina certification received at Jericho, in progress at Coal Harbour.

Power: 15A

WiFi: Yes

Water on dock: Yes

Restrooms Yes

Showers: Yes

Alternative Mooring Options: None

Alternative Mooring Notes: Alternate marinas in False Creek. Anchorage to West of Jericho docks available but not normally recommended.



Vancouver Rowing Club

PO Box 5206 — 450 Stanley Park Drive Vancouver, BC V6B 4B3 Canada





Club Information

Commodore Stephen Barbour Club Contact Phone: 604-687-3400 Email: office@vancouverrowingclub.ca WEB page: https://http://www.vancouverrowingclub.ca

Club House

Hours: Office: Mon-Fri 0900-1900 Sat&Sun 1000-1600. Members Bar: Tues-Sun. **Comments:** One of the heritage buildings in Vancouver

Local Area

Laundry: No Restaurants: Many within walking distance Transportation: Bus service

Local Marine Services

Name: Wright Mariner Supply & Yacht Services Phone: (604) 682-3788 Pump-Out: No Fuel: No Haul-Out: No VHF Channel: Chandlery: Yes Other Information: Fuel nearby on floating barge at

entrance to Coal Harbour. Pump out at every slip.

Moorage

Moorage is with: Yacht Club

GPS: 49° 17.779' N 123° 08.031' W

Location: Guest Dock near clubhouse. See "Linked Page".

Dockage:

Restricted Dates:

Boater's Contact: Michelle

Contact Phone: 604-687-3400

Time Limit: VRC will match what the reciprocal club offers, up to a maximum of two days free. Add'l at \$1.50/ft/day. Maximum stay 7 days. Longer possible if space permits. Reservations recommended.

Rafting: Not Allowed

Terms: Dock at guest dock & go to office for berth. Power available \$3/day. Pump-out available at every slip.

Facility Comments: \$50 deposit required for access fob. Ice. Garbage shed. No charcoal BBQs on docks. Laundry within 15 min. walk.

Power: 20A,30A

WiFi: Yes

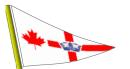
Water on dock: Yes

Restrooms Yes

Showers: Yes

Alternative Mooring Options: Marina

Alternative Mooring Notes: Royal Vancouver Yacht Club Coal Harbour Marina Bayshore West Marina



Canadian Forces Sailing Assoc.

1001 Maple Bank Road Victoria, BC V9A 4M2 Canada Region: Islands BC Canada



Club Information

Commodore

Christopher Maier

commodore@cfsaesq.ca

Club Contact

Phone: 250-385-2646 Bar (closed Mon), 250-385-8873 Office (open Tues. & Thurs.)

Email: manager@cfsaesq.ca

WEB page: https://http://www.cfsaesq.ca/

Club House

Hours: Clubhouse opens 1600 Tuesday - Friday 1400-1900 Saturday. 1400- 1900Sunday except Race Sundays 1200

Comments:

Local Area

Laundry: Yes

Restaurants: Yes Transportation: Local buses near.

Local Marine Services

Name: Phone: Pump-Out: No Fuel: No Haul-Out: No VHF Channel: 10 Port Security Chandlery: No Other Information:

Moorage

Moorage is with: Yacht Club

GPS: 48° 26.29 N 123° 26.05' W

Location: Guest dock at end of main float marked by blue bull rail both sides. May be directed to a vacant berth. Slips are inside of barrier barges. Enter around east or west of barges to visitor slips.

Dockage: 70ft total for 2 to 4 boats. FCFS. Maximum boat size is 40 feet

Restricted Dates:

Boater's Contact: Pierre Berube

Contact Phone: 250-385-2467 Foreshore /250-385-2646 Bar

Time Limit: First 2 days free. (Add'I @ \$.50/ft. for 7 more days twice yearly but not consecutively. Boats not to be left unattended overnight. No reciprocal available June 7,8,9, 2013.

Rafting: Not Allowed

Terms: REQUIRED to Call Port Security on VHF 10 prior to entering & leaving Esquimalt Harbour. Keep yellow buoys to starb'd on entering. Naval Guard Vessels may challenge. Fill out reciprocal registration avilable at head of ramp or clubhouse.

Facility Comments: See Duty Bartender or Foreshore Attendant for Gate Code. Showers & washrooms at clubhouse. Free WiFi Electrical connection is free. Fly your club burgee. Boat not to be left unattended overnight

Power: 15A

WiFi: Yes

Water on dock: Yes

Restrooms Yes

Showers: Yes

Alternative Mooring Options: Marina

Alternative Mooring Notes: Nearby marinas in Victoria Inner Harbour



Capital City Yacht Club

10630 Blue Heron Road RR# 3 Sidney, BC V8L 5S6 Canada Region: Islands BC Canada



Club Information

Commodore

Curtis Belanger

commodore@ccyc.ca

Club Contact

Phone: send email to info@ccyc.ca

Email: info@ccyc.ca

WEB page: https://www.ccyc.ca

<u>Club House</u> Hours:

Comments:

Local Area

Laundry: Yes

Restaurants: Yes.

Transportation: Walking distance to BC Ferries at Swartz Bay. Bus to the Anacortes ferry in Sidney. One block to bus stop with direct service to Sidney & Victoria (70). A transfer to Butchart Gardens is possible.

Local Marine Services

Name:

Phone:

Pump-Out: Yes

Fuel: Yes

Haul-Out: Yes

VHF Channel:

Chandlery: Yes

Other Information: Fuel, Haul-out & Chandlery near. Customs clearance available at Van Isle Marina fuel dock, immediately to port on entering Tsehum Harbor. Contact Customs on VHF 66. Phone 888-226-7277 after hours.

Moorage

Moorage is with: Yacht Club

GPS: 48° 40.351' N 123° 25.138' W

Location: Sidney area - W side of Tsehum Harbour - SE side of Blue Heron Basin. Follw dredged channel carefully. Depth 5 ft at low tide. Even shallower at 0 tide.

Dockage: 50' on visitors dock & vacant slips. 50' max length + 14.5' width.

Restricted Dates:

Boater's Contact:

Contact Phone: 250-656-4512 or email info@ccyc.ca

Time Limit: 2 days free/twice a year then \$0.50/ft/day after for 5 day, 9 days/year. Facilities fee \$5.00 per day (includes 30amp power).

Rafting: Not Allowed

Terms: Tie up Guest Dock "A" (red). Register @ Kiosk to find available slip or stay at visitors' dock if no slips available.

Facility Comments: Get entry card to gate & clubhouse from YC members. Pay for power in Canadian funds \$5. Ice available.

Power: 30A

WiFi: Yes

Water on dock: Yes

Restrooms Yes

Showers: Yes

Alternative Mooring Options: None

Alternative Mooring Notes:



Deep Bay Yacht Club

Box 169 Bowser, BC V0R 1G0 Canada Region: Islands BC Canada



Club Information

Commodore

Derrick Ward commodore@dbyc.ca 250-752-9076

Club Contact

Phone: 250-757-2000 - Don Manness or Charlie Cropper 250-335-1903

Email: commodore@dbyc.ca

WEB page: https://www.dbyc.ca

Club House

Hours: Floating Clubhouse is locked except for meetings and social events.

Comments: Clubhouse decks & BBQ available for reciprocals. May use clubhouse w prior permission of DBYC executive.

Local Area

Laundry: No

Restaurants: Cafe & store at marina. Village of Bowser is 1 hour walk. Grocery store will give ride back to marina.

Transportation: May be able to catch bus or get ride with local.

Local Marine Services

Name: Phone: Pump-Out: Yes Fuel: No Haul-Out: No VHF Channel: Chandlery: No Other Information: Boat grid available. Pre-book with wharfinger Daniel Wild 250-757-9331.

Moorage

Moorage is with: Yacht Club GPS: 49° 27.953' N 124° 43.619' W

Location: Tie up temporarily on East side of clubhouse & check list for available reciprocal slips.

Dockage: Phone ahead

Restricted Dates:

Boater's Contact:

Contact Phone:

Time Limit: 1 night/year. Add'l nights @ \$0.50/ft. arranged w marina manager.

Rafting: Not Allowed

Terms: Instructions posted at floating clubhouse (flagstaff) w list of available reciprocal berths. Register w marina manager.

Facility Comments: Toilet & coin operated showers in new grey cement block building at foot of wharf.

Power: 15A

WiFi: No

Water on dock: Yes

Restrooms Yes

Showers: Yes

Alternative Mooring Options: Marina

Alternative Mooring Notes: Deep Bay Private Marina Facility 250-757-8664 / 250-830-8589 (cell) Deep Bay Harbour Authority 250-757-9331 Robert



Maple Bay Yacht Club

6337 Genoa Bay Road Duncan, BC V9L 5Y4 Canada Region: Islands BC Canada



Club Information

Commodore Ken Kidd commodore@mbyc.bc.ca 250 896 2033

Club Contact

Phone: 250-746-4521

Email: officemanager@mbyc.bc.ca

WEB page: https://www.mbyc.bc.ca

Club House

Hours: Summer: early May - post Labour day September Daily 2 pm - 9 pm Winter: Monday, Tuesday, Thursday, Saturday & Sunday 2 pm - 7:30 pm Wednesday & Friday 2 pm - 9 pm Closed on StatutoryHolidays **Comments:** Large sun deck with spectacular views. Fully licensed bar. Big screen TV. BBQ pit on the grounds. Wednesday night movie & light dinner. Friday night dinners - visitors welcome. Limited seating. Please reserve in advance. Wireless internet for members and registered guests.

Local Area

Laundry: Yes

Restaurants: Friday night dinner and Wednesday night movies with light meal. Must reserve for dinner by calling club house. Cash payment only for dinners. Restaurants & pub nearby

Transportation: taxis - ask at club house

Local Marine Services

Name: Lindstrom Marine, Maple Bay

Phone: (250) 748-9199

Pump-Out: No

Fuel: Yes

Haul-Out: Yes

VHF Channel: 66A

Chandlery: Yes

Other Information: MAX BOAT LENGTH ON BREAKWATER 50' Ice and payphone available No BBQs on docks Pets must be on leash at all times Doggie Heaven located behind fire hydrant adjacent to Club front lawn. Please clean up after your pets.

Moorage

Moorage is with: Yacht Club

GPS: 48° 48.18' N 123° 36.13' W

Location: Maple Bay - Vancouver Island side of Sansum Narrows Yellow Zone is reserved for MBYC members at all times.

Dockage: NO RESERVATIONS - 400' Outside breakwater NOTE Max. boat length 50', recently changed from 60'. First come first served.

Restricted Dates: July 7-9 2017 due to Saltspring Vendee race Sept. 1-4 2017 inclusive to accommodate racers attending annual regatta.

Boater's Contact: Dock Master

Contact Phone: 250-710-2350

Time Limit: 5 nights/month. \$5.50 first night - \$0.50/ft/day after that to max of 5 nights(includes power, showers,internet, &garbage/reycling).

Rafting: Not Allowed

Terms: Register at clubhouse or with Dockmaster. Proof of current club membership required.

Facility Comments: \$5.50 charge includes power, showers, recycling, garbage, WiFi, Ice available in the club house, ask the staff. Showers & washrooms are located on lower level of clubhouse.

Power: 15A,30A

WiFi: Yes

Water on dock: Yes

Restrooms Yes

Showers: Yes

Alternative Mooring Options: None

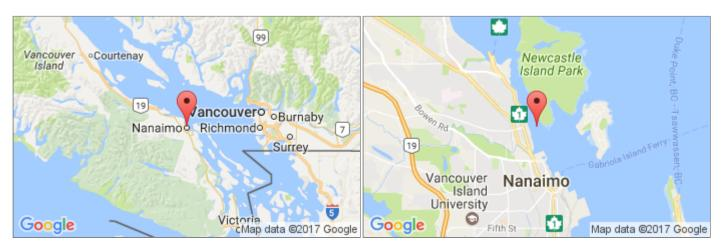
Alternative Mooring Notes:



Nanaimo Yacht Club

Region: Islands BC Canada

400 Newcastle Avenue Nanaimo, BC V9S 4J1 Canada



Club Information

Commodore

Rob Wiebe

Club Contact

Phone: 250-754-7011

Email: nyc@nanaimoyc.ca

WEB page: https://www.nanaimoyc.ca

<u>Club House</u> Hours: Look for posted Notices Comments:

Local Area

Laundry: Yes

Restaurants: Many restaurants & stores available. Thrifty's Foods will deliver. Map with walking distances available at the NYC office. Check out what is happening in Nanaimo at www.tourismnanaimo.com

Transportation: Taxi, bus, car rental. See office for details.

Local Marine Services

Name: See office for listings or suggestions.

Phone:

Pump-Out: Yes

Fuel: Yes

Haul-Out: Yes

VHF Channel:

Chandlery: Yes

Other Information:

Moorage

Moorage is with: Yacht Club

GPS: 49° 10.669' N 123° 56.395' W

Location: Nanaimo Yacht Club

 $\textbf{Dockage:}\ 400'\ (Max\ Vessel\ length\ 60')\ April - Oct.\ outside\ east\ &\ south\ breakwater.\ Max\ length\ 60'$

Restricted Dates:

Boater's Contact: Main Office / Rusty Kostka - Operations Manager Contact Phone: 250-754-7011

Time Limit: Members in good standing of reciprocal yacht clubs shall be allowed to moor for five days per 30 day period. The first night is free moorage. Service and Utility Fees charged separately from moorage. Subsequent nights charged at the Sumer rate (\$0.75/ft), Winter rates (\$0.75/ft)

Rafting: Not Allowed

Terms: Must show proof of \$1,000,000 Insurance minimum liability coverage and yacht club card when registering. WiFi password available at office. Ice avail. Upon arrival, first look for moorage on the outside of K and L floats. If no space is available proceed to the "visitor check-in zone" in Newcastle Channel marked by yellow paint, approximately 45 feet in length, situated at the southern end of H dock for temporary tie up. This will allow visitors to dock, contact staff, and with assistance be allocated an inside space, if available. Reciprocal Moorage is available on a a first come, first served basis. Sorry, no reservations. Depth 10-30 ft. Check-out @ noon.

Facility Comments: Garbage, returnable beverage container, Recyclable mixed item bin are provided by NYC.

Power: 30A

WiFi: Yes

Water on dock: Yes

Restrooms Yes

Showers: Yes

Alternative Mooring Options: Mooring Balls, Anchorage, Marina

Alternative Mooring Notes: Nanaimo Boat Basin or anchorage at Newcastle Marine Park. Additional paid moorage at various marinas along Newcastle Channel.



Royal Victoria Yacht Club

3475 Ripon Road Victoria, BC V8R 6H1 Canada Region: Islands BC Canada



Club Information

Commodore Gordon Wilkinson Club Contact Phone: 250-592-2441 Email: info@rvyc.ca WEB page: https://www.rvyc.bc.ca

Club House

Hours: Office: Mon. - Sat. 0900 - 1700 Comments: Bar/Chartroom hours are Mon - Thu: 1700 - 2300, Fri - Sun: 1200 - 2200. Dining Room/Fine Dining hours are Wed -Thu 1200 - 1400 and 1700 - 2000, Fri 11:30 - 2100, Sat - Sun 1200 - 2000.

Local Area

Laundry: Yes

Restaurants: Cadboro Bay Shopping Center (reached by tender or walking 1.5 km) w. supermarket, pub, pharmacy, restaurant, bookstore & more (beer and wine store)

Transportation: Bus service (#11) stops at RVYC - takes you to shopping, liquor store, & medical center/hospital. Exact change required.

Local Marine Services

Name: Oak Bay Marina

Phone: (250) 598-3369

Pump-Out: No

Fuel: Yes

Haul-Out: Yes

VHF Channel: 9

Chandlery: Yes

Other Information: Fuel, marine supplies, ways avail in Oak Bay approx. 2.5 km.

Moorage

Moorage is with: Yacht Club

GPS: 48° 27.15' N 123° 17.67' W

Location: In Cadboro Bay - One finger on outer dock and as assigned by the Foreshore

Dockage: 100' and vacated slips if available.

Restricted Dates: No reciprocal moorage avail Opening Day, Memorial Day weekend (Swiftsure), & Easter Seals Regatta (Sept).

Boater's Contact: Foreshore (open 800 - 1630 dly & til 2000 summer wkdys) or Bar

Contact Phone: 250-592-3433

Time Limit: Full: 2 nights free, \$3 elec charge, no facility fee. Basic: 1 night free, \$3 elec charge, \$5 facility fee. - Additional moorage time is available at the discretion of the General Manager and is charged at posted rates. Please view this document to determine full or basic status and for full details of reciprocal moorage policy: http://www.rvyc.bc.ca/images/Club%20Documents /Reciprocals_w_RVYC_2014.pdf

Rafting: Not Allowed

Terms: Moor at visitors dock then register at Foreshore or Bar. If required, contact Canada customs at 888-226-7277.

Facility Comments: Phone & Ice avail. Key \$10 deposit. Garbage.

Power: 30A

WiFi: Yes

Water on dock: Yes

Restrooms Yes

Showers: Yes

Alternative Mooring Options: Anchorage

Alternative Mooring Notes:



Schooner Cove Yacht Club

P.O. Box 9 Nanoose Bay, BC V9P 9J9 Canada Region: Islands BC Canada



Club Information

Commodore Peter Howles commodore@scyc.ca Club Contact Phone: Contact Fairwinds Schooner Cove Marina Email: vice_commodore@scyc.ca WEB page: https://www.scyc.ca

Local Area

Laundry: Yes

Restaurants: Shuttle service by marina staff to restaurant & pub at nearby Fairwinds Country Club. Quality Foods will deliver orders (250-468-7131).

Transportation: Oceanside Taxi 250-954-8294. Budget Rent-a-Car - delivered to marina (250-468-7131)

Local Marine Services

Name: Phone: Pump-Out: Yes Fuel: Yes Haul-Out: No VHF Channel: 66A (low) Chandlery: No

Other Information: mobile marine service

Moorage

Moorage is with: Marina

GPS: 49° 17.250' N 124° 08.050' W

Location: Use Navigation charts ** Caution: Schooner Reef **

Dockage: 150' Total

Restricted Dates:

Boater's Contact: Marina office is located in a trailer at the top of the ramp.

Contact Phone: 250-468-5364 or 800-663-7060

Time Limit: 2 non-consecutive nights/year: subsequent nights at marina rates.

Rafting: Not Allowed

Terms: Call marina ahead for slip assignment, reciprocal space is available on first come first serve basis. 15' depth at 0 tide. Summer Hours: 7-7; Winter hours: 10 - 4 (closed Weds). Power 15-30 amp for fee.

Facility Comments: Marina office & washrooms etc are in trailer at the top of the ramp. Internet 'Shaw go WiFI'

Power: 15A,30A

WiFi: No

Water on dock: Yes

Restrooms Yes

Showers: Yes

Alternative Mooring Options: None

Alternative Mooring Notes: Very small cove - nothing near by.



Sidney North Saanich Yacht Club

P.O. Box 2521 — 1949 Marina Way Sidney, BC V8L 4B9 Canada Region: Islands BC Canada



Club Information

Commodore Cathy Harris commodore@snsyc.ca Club Contact Phone: 250-656-4600 Email: info@snsyc.ca WEB page: https://www.snsyc.ca

Club House

Hours: Bar Open: Wed - Fri from 4 pm, Sat from noon, and Sun from 10
AM. Kitchen open same hours except closes at 4 PM on Sundays.
Dinners Wed - Sat. Light meals whenever kitchen is open.
Comments: The Club House has a restaurant for casual dining, a bar, a sun deck with spectacular views. Reciprocal washrooms are located in the basement which can be accessed by key codes supplied at the bar.

Local Marine Services

Name: 4 local marinas with fuel and haul-out

Phone:

Pump-Out: Yes

Fuel: Yes

Haul-Out: Yes

VHF Channel:

Chandlery: Yes

Other Information: See "Information for Visitors" pamphlet available at dock or clubhouse for info on above. Customs clearance available at Van Isle Marina fuel dock, immediately to port on entering Tsehum Harbor. Tie up, then phone 888-226-7277 from phone booth.

Local Area

Laundry: No

Restaurants: Town of Sidney is a short walk plus a 10-minute bus ride away. See "Information for Visitors" pamphlet available at dock or clubhouse for more info.

Transportation: Regular bus service or Taxi 250-656-1111

Moorage

Moorage is with: Marina

GPS: 48° 40.40' N 123° 25.02' W

Location: Western side of Tsehum Harbour - Blue Heron Basin -North of Sidney. The reciprocal dock is located immediately behind the rock breakwater. SNSYC owns the dock, which is located in North Saanich Marina.

Dockage: 260

Restricted Dates: 30 March to 2 April for Patos Race, 4-6 May for Opening Day

Boater's Contact: None, see Instructions link below for more information.

Contact Phone: 250-656-4600

Time Limit: Three nights/month. \$5.00 first night to cover power and showers. \$5 plus \$0.75/ft. second and third nights.

Rafting: Not Allowed

Terms: No reservations accepted. Register at cubicle on dock then at bar, in the club house. Use west side of dock only. Starboard tie if bow in. One small boat (20' max) can tie across the end of the dock. Stay in marked channel when approaching breakwater. Controlling depth in channel is 2 metres at zero tide. Rafting is not usually allowed.

Facility Comments: Scenic restaurant open Wed-Sun with dinners Wed-Sat. Welcoming bar open Wed-Sun. Free internet wireless at dock, Shaw Go-Wifi. Also within SNSYC clubhouse. Laundry across harbour.

Power: 15A

WiFi: Yes

Water on dock: Yes

Restrooms Yes Showers: Yes

.

Alternative Mooring Options: Anchorage

Alternative Mooring Notes: Anchorage can be found at Sidney Spit, Gulf Islands National Park Reserve.



Anacortes Yacht Club

Region: Northern Inland Waters WA USA

611 Rotary Park Lane — 611 Rotary Park Lane Anacortes, WA 98221 USA



Club Information

Commodore

John Wilkinson Wilkinson.JohnR@gmail.com 713-806-0636

Club Contact

Phone: 360-293-5277

Email: info@anacortesyachtclub.com

WEB page: https://www.anacortesyachtclub.org

Club House

Hours: Open Fridays at 17:30 for social hour. Second Friday monthly meetings. Fourth Fridays \$5 dinner night. Summers open Wednesdays after racing.

Comments: NE end of Cap Sante Boat Haven - near P & Q docks.

Local Area

Laundry: Yes

Restaurants: Near

Transportation: SKAT (Skagit Transit bus), Merts Taxi, Rental cars available in town.

Local Marine Services

Name: Phone: Pump-Out: Yes Fuel: Yes Haul-Out: Yes VHF Channel: 66A Chandlery: Yes Other Information:

Moorage

Moorage is with: Marina

GPS: 48° 30.750' N 122° 36.300' W

Location: End of O dock.

Dockage: End of "O", Max available 83 feet.

Restricted Dates: 31 March - 2 April for Tulip Regatta participants 22 June - 25 June for Windermere Regatta 29 June - July 2 for SC27 Nationals

Boater's Contact: Harbormaster

Contact Phone: 360-293-0694 / 360-661-5000 (after hours)

Time Limit: April - Sept - 2 nights/month - 6 days/year max. / Oct. - March -Limited recipr. Call in advance.

Rafting: Required

Terms: 2 slips - "O" 91 (50 ft. max.) & "O" 98 (33 ft. max). No reservations, first come first served. Sign in at the kiosk and fly your burgee. Rafting must be permitted to 2 abreast limit, no overhang into fairway. Electrical hook up available for \$5.00 per night. See kiosk.

Facility Comments:

Power: 30A WiFi: Yes Water on dock: Yes Restrooms Yes Showers: Yes Alternative Mooring Options: Marina Alternative Mooring Notes:



Bellingham Yacht Club

2625 So. Harbor Loop Drive Bellingham, WA 98225 USA **Region:** Northern Inland Waters WA USA



Club Information

Commodore Neil Bennett commodore@byc.org

360-733-7390

Club Contact

Phone: 360-733-7390

Email: commodore@byc.org

WEB page: https://www.byc.org

Club House

Hours: 5p-9p Tues - Fri Comments: Bar & Lounge "Fri@Five" (1st & 3rd Fridays) Wednesday Burgers & Brew Thursday Carne Asada Taco Night Guests must be signed in by a BYC member and wear name badge

Local Area

Laundry: Yes

Restaurants: Americas Cup Coffee (360)594-4660, Web Locker Restaurant (360)676-0512, Nikki's Bar & Restaurant (360)332-2505,

Transportation: Taxi - Yellow Cab 360-733-8294 (TAXI)

Local Marine Services

Name: Seaview North Boatyard

Phone: (360) 676-8282

Pump-Out: Yes

Fuel: Yes

Haul-Out: Yes

VHF Channel: N/A

Chandlery: Yes

Other Information: Full-service Port. Redden Marine Supply (360) 733-0250, LFS Marine Supplies (360) 734-3336, Squalicum Canvas & Sail Repair (360)733-4353, Top-to-Bottom Dive Marine Services (360)671-7022, San Juan Electronics (360)733-6264, Tri-County Dies

Moorage

Moorage is with: Yacht Club GPS: 48 ° 45.448' N 122 ° 30.305' W

Location: Guest Dock in front of Clubhouse.

Dockage: 100' total for 2 - 4 boats

Restricted Dates: Opening Day - 1st Saturday in May, Bellingham Youth Regatta - Aug 9-10, 2014, PITCH Regatta - Labor Day Weekend 2014, PAC RIM Regatta - Sept 7-13, 2014, Dale Jepson One Design Regatta - Sept 19-21, 2014

Boater's Contact: Steve Hayward

Contact Phone: 206-850-9017

Reimbursement: N/A

Time Limit: 3 days

Rafting: Not Allowed

Terms: First come first served basis. Moorage envelopes available at east end of dock near ramp. The first night's moorage is free; thereafter, the moorage is \$.50/foot per night. Power on the dock is \$5.00 per day for each day used. Moorage is limited to three days except by special arrangement.

Facility Comments: Shower & Restrooms at top of ramp Propane, 4000 lbs lifts, boat ramp. All Local Facilities available from Squalicum Harbor. 24 hr Harbor Office & Gate Codes 360-739-8131

Power: 30A

WiFi: Yes

Water on dock: Yes

Restrooms Yes

Showers: Yes

Alternative Mooring Options: Marina

Alternative Mooring Notes: Squalicum Harbor VHF 16 or phone (360) 676-2542 Visitor moorage is located on side-tie docks at Gates 3,9, and 12. No reservations accepted and is assigned first-come, first-served basis.



Corinthian Yacht Club of Bellingham

P.O. Box 101 Bellingham, WA 98227 USA Region: Northern Inland Waters WA USA



Club Information

Commodore

Laurent Martel Laurenttelesfore@gmail.com 360-815-3980

Club Contact

Phone:

Email:

WEB page: https://www.cycbellingham.org

Local Area

Laundry: Yes Restaurants: Anthonys, The Loft, Giuseppes Transportation:

Local Marine Services

Name: Phone: Pump-Out: Yes Fuel: Yes Haul-Out: Yes VHF Channel: 16 Chandlery: Yes

Other Information: Full-service Port. Redden Marine, LFS both within walking distance.

Moorage

Moorage is with: Marina

GPS: 48° 45.411' N 122° 29.952' W

Location: East entrance Squalicum Hbr - Gate 9 - "O" dock. West side

Dockage: 40' - See link below and Linked Page for details.

Restricted Dates:

Boater's Contact: Office

Contact Phone: 360-676-2542

Time Limit: 24 hours

Rafting: Not Allowed

Terms: CYC members' vacant berths only. See blue star map. If no slips available, use visitor dock. Register with Port of Bellingham, inform port that you are a CYC member, port will bill us.

Facility Comments:

Power: 30A

WiFi: Yes

Water on dock: Yes

Restrooms Yes

Showers: Yes

Alternative Mooring Options: Marina

Alternative Mooring Notes: CYC member's vacant berths only. See blue star map. If no slips available, use visitor dock. Register with Port of Bellingham, inform port that you are a CYC member, port will bill us.



Fidalgo Yacht Club

P.O. Box 1838 — 6046 Sands Way Anacortes, WA 98221 USA





Club Information

Commodore

Jerry Schutzler

jcs4905@comcast.net

Club Contact

Phone:

Email:

WEB page: https://www.fidalgoyachtclub.org

Club House

Hours: Sat. Bar night 5:00PM till 8:00PM CALL AHEAD **Comments:** Clubhouse at Skyline---- 6046 Sands Way, Anacortes, Wa. 2ND STORY Club House available for rent.

Local Area

Laundry: Yes

Restaurants: Convenience store a short walk from the marina

Transportation: Local, Regional and Airport buses are available. Check Marina office for locations

Local Marine Services

Name: Skyline Marine

Phone:

Pump-Out: Yes

Fuel: Yes

Haul-Out: Yes

VHF Channel:

Chandlery: No

Other Information: Convenience store a short walk from the marina

Moorage

Moorage is with: Marina

GPS: 48° 29.556 N 122° 40.824W

Location: Skyline Marina slips S1 & S2 located on the fuel dock

Dockage: FYC has 2 slips S1 & S2. Both slips are 45 feet in length. Rafting must be allowed two deep, not to exceed 30 feet in total width.Make sure to leave fenders out when you leave your boat. The boat clos

Restricted Dates: Reciprocal moorage is not available from November 1 to April 30

Boater's Contact: Please sign the guest register

Contact Phone:

Reimbursement: Electrical payments are to be deposited in the lock box located on the west side of the Marina office

Time Limit: 2 nights/30 days (5/15 to 9/15) and no more than 6 nights/year.

Rafting: Required

Terms: We have two slips S 1 & S 2 Rafting must be allowed two deep for a total width not to exceed 30.Make sure to leave fenders out when you leave the boat. The boat closest to the dock will have access to 30 AMP power, but the rafted boats will not have access to power. Please sign in and place your contribution for electrical usage in the envelope provided. Electrical payments should be deposited in the locked mail box located on the south side of the Marina office. Enjoy your stay.

Facility Comments: All boating facilities are provided and maintained by Skyline Marina. \$5 charge for electricity. Airport nearby.

Power: 30A

WiFi: No

Water on dock: Yes

Restrooms Yes

Showers: No

Alternative Mooring Options: None

Alternative Mooring Notes: Please note Reciprocal moorage is available May 1 through October 31.



Flounder Bay Yacht Club

2400 Skyline Way Anacortes, WA 98221 USA **Region:** Northern Inland Waters WA USA



Club Information

Commodore

Justin Gill justingill74@yahoo.com 360-921-0540

Club Contact

Phone: Go to www.fbyc.com and hit contact us. Webmaster will forward question to correct person.

Email: flounderbayyc@gmail.com

WEB page: https://www.fbyc.com

Club House

Hours: Use of Club House w. prior arrangements w. Dockmaster.

Comments: On D & E docks - Full galley, restroom, dining area, WiFi, TV, & gas BBQs.

Local Area

Laundry: Yes

Restaurants: One block away.

Transportation: SKAT - transit bus two blocks away. Taxi service available to town. http://www.skagittransit.org/

Local Marine Services

Name: Phone: Pump-Out: Yes Fuel: Yes Haul-Out: Yes VHF Channel: 16 Chandlery: Yes Other Information: At the fuel dock

Moorage

Moorage is with: Marina GPS: 48° 29.476' N 122° 40.843' W Location: In Skyline Marina. Check-in courtesy dock near the ramp to the clubhouse. Dockage: Member vacant slips only - 44' max length **Restricted Dates: Boater's Contact:** Contact Phone: 360-293-5134 Time Limit: 5 days / calendar year Rafting: Not Allowed Terms: After check-in find vacant guest moorage slip listed in laundry room. **Facility Comments:** Power: 30A WiFi: Yes Water on dock: Yes Restrooms Yes Showers: Yes Alternative Mooring Options: None **Alternative Mooring Notes:**



Orcas Island Yacht Club

P.O. Box 686 — 876 Deer Harbor Rd Eastsound, WA 98245 USA





Club Information

Commodore

Dianne Jordan wilsgold@aol.com

360-376-6606

Club Contact

Phone: 360-376-5577 picnic shelter or Port Captain

Email: Use contact form on WEB page

WEB page: https://oiyc.org

Club House

Hours: Picnic shelter/clubhouse are open 24/7. **Comments:** Picnic shelter with BBQ, sink/clean-up area & local phone. The water in bathroom is turned off in winter and the phone and WiFi are turned off until the end of April. The bathroom hallway will be under combination lock during the boating season and the combination will be in the kiosk.

Local Area

Laundry: No

Restaurants: The Kingfish Dining Room (aka West Sound Cafe) is near the OIYC dock (closed in winter). There are many other restaurants on the island.

Transportation: 360-376-7433 Shuttle & Rental Cars www.orcasislandshuttle.com 360-376-TAXI (8294) Orcas Island Taxi

Local Marine Services

Name: West Sound Marina

Phone: 360-376-2314

Pump-Out: Yes

Fuel: Yes

Haul-Out: Yes

VHF Channel: 16 monitored by West Sound Marina

Chandlery: Yes

Other Information: West Sound is a full service marina adjacent to the OIYC reciprocal dock.

Moorage

Moorage is with: Yacht Club

GPS: 48° 37.858' N 122° 57.595' W

Location: West Sound, Orcas Island. All of the dock is reserved for reciprocal yacht club visitors except the East Side (Yellow Zone), which is reserved for OIYC members.

Dockage: 200' - unattended. Fill west side and east side outside the yellow zone. 2 boats tied side-to-side is allowed. 3 or more boats tied side-to-side is not permitted. Please stern-tie when dock is busy.

Restricted Dates: The entire dock is reserved for OIYC members for Opening Day (the first weekend in May) and for the round-the-County Race (the second weekend of November).

Boater's Contact: Mark Gasser

Contact Phone: 206-465-3490 (cell) 360-376-5577 (picnic shelter)

Time Limit: 2 days.

Rafting: Required

Terms: Dock in front of Picnic Shelter. No Reservations. Tie up, then dock-box sign in. Fly your Burgee.

Facility Comments: Picnic Shelter with local-only phone, big kitchen sinks, and bathrooms w showers. 2017 Restroom Combination will be 5577.

Power: None

WiFi: Yes

Water on dock: No

Restrooms Yes

Showers: Yes

Alternative Mooring Options: Anchorage, Marina

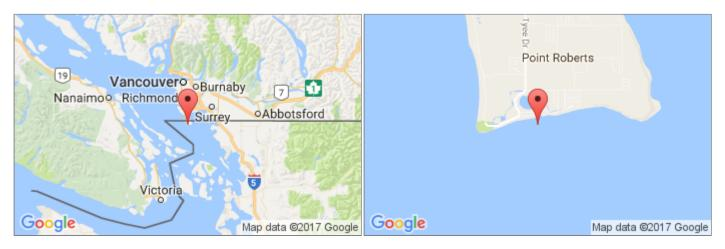
Alternative Mooring Notes: West Sound Marina 360-376-2314 VHF16 info@westsoundmarina.com Anchor in 30-50ft w heavy anchor to break hardpan bottom. Mooring balls are private.

Point Roberts Yacht Club



P.O. Box 889 Point Roberts, WA 98281 USA

Region: Northern Inland Waters WA USA



Club Information

Commodore

Drew Rickard drewj9@telus.net (604) 952-7744

<u>Club Contact</u> Phone: Email: See "Directors" page on web site WEB page: <u>https://www.pointrobertsyachtclub.com</u>

Local Area

Laundry: Yes Restaurants: Restaurant & pub (closed for fall/winter) Transportation:

Local Marine Services

Name: Westwind Marine Services Phone: (360) 945-5523 Pump-Out: Yes Fuel: Yes Haul-Out: Yes VHF Channel: 66A Chandlery: Yes

Other Information: Full-service boat yard. US customs (360-945-5211) dock on starboard as you enter marina.

Moorage

Moorage is with: Marina

GPS: 48° 58.398' N 123° 03.827' W

Location: Marina Office on 2nd floor. Tues - Sat. 9 am - 5 pm with extended hours during the boating season.

Dockage: 2 boats max. - Contact marina at least 48 hours ahead to make reservations prior to visit.

Restricted Dates:

Boater's Contact:

Contact Phone: 360-945-2255 & 360-945-2166 (after hours)

Time Limit: 48 hours \$5/day - 2 days/year. Add'l nights \$1.25/ft./day. Privileged extended for two vessels at one time. Contact marina prior to arriving for reservation.

Rafting: Not Allowed

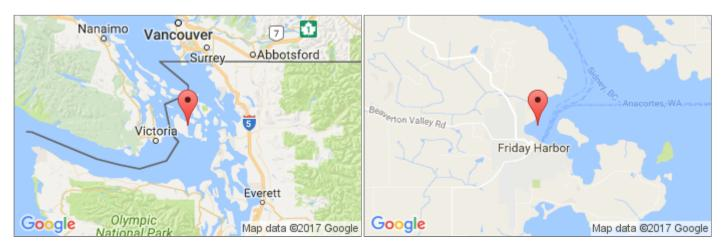
Terms: Upon arrival proceed to the fuel dock to check in, after first clearing customs (if necessary). Boats will receive packet at check-in w. maps, phone #, etc.

Facility Comments: Power: 30A WiFi: Yes Water on dock: Yes Restrooms Yes Showers: Yes Alternative Mooring Options: None Alternative Mooring Notes:



San Juan Island Yacht Club

P.O. Box 67 — 273 Front Street Friday Harbor, WA 98250 USA **Region:** Northern Inland Waters WA USA



Club Information

Commodore

Bill Feyerherm Commodore@sjiyc.com 360-370-5389

Club Contact

Phone: 360-378-3434

Email: sjiyc@rockisland.com

WEB page: https://www.sjiyc.com

Club House

Hours: Open when burgee is flying at S end clubhouse. Hrs posted at front door.

Comments: Clubhouse @ NE end of Front Street (2nd floor) just above US Customs office at head of E dock. Bar, Lounge, Restaurant, Restrooms & Showers.

Local Area

Laundry: Yes

Restaurants: Many restaurants, shops, & grocery just short walk.

Transportation: San Juan Transit 360-378-8887 / Island Scooters 360-378-8811 / SJ Limousine 360-378-6777.

Local Marine Services

Name: Port of Friday Harbor

Phone: 360-378-4740

Pump-Out: Yes

Fuel: Yes

Haul-Out: Yes

VHF Channel: 66A

Chandlery: Yes

Other Information: Fuel at Texaco dock. Propane/Ice blocks avail. at Fuel dock. Marine & Hardware store in town.

Moorage

Moorage is with: Marina

GPS: 48° 32.359' N 123° 00.932' W

Location: Port of Friday Harbor. "F" dock immediately inside NW entrance to docks - look for burgee/logo & signs.

Dockage: 80' - First come, first served.

Restricted Dates:

Boater's Contact: Tami Hayes

Contact Phone: 360-378-2688

Time Limit: First 24 hours free. Second night at Port rate. Max. 2 nights/30-day period.

Rafting: Required

Terms: Check in w. Port Office. Rafting allowed up to 3 boats deep.

Facility Comments: Restrooms, Showers, Garbage & recycling at head of main dock. Laundry on 'A' street & Nichols Street.

Power: 30A

WiFi: Yes

Water on dock: Yes

Restrooms Yes

Showers: Yes

Alternative Mooring Options: Anchorage, Marina Alternative Mooring Notes:



Semiahmoo Yacht Club

9540 Semiahmoo Parkway #117 Blaine, WA 98230 USA **Region:** Northern Inland Waters WA USA



Club Information

Commodore

Lynette Morris-Reade

commodore@semiahmooyc.com

Club Contact

Phone:

Email: communications@semiahmooyc.com

WEB page: https://www.semiahmooyachtclub.com

Local Area

Laundry: Yes

Restaurants: Yes. Basic groceries at marina store. Beer & wine. Coffee and soup. Some boating supplies also available. Renowned Semiahmoo Resort with great dining and amenities right beside the Marins

Transportation:

Local Marine Services

Name:

Phone:

Pump-Out: Yes

Fuel: Yes

Haul-Out: No

VHF Channel: 68

Chandlery: Yes

Other Information: Excellent prices on fuel at Semiahmoo Marina. High speed pump for large purchases. Good place to fill up before going to Canada. Marine supplies and some groceries available in store.

Moorage

Moorage is with: Marina

GPS: 48° 59.41' N 122° 47.64' W

Location: Near Blaine. In Drayton Harbor, close to the Canadian border. Marina next to Semiahmoo Resort. For a marina map go to http://www.semiahmooyachtclub.com/Visitors.html.

Dockage: 60' at recip. slip on fuel dock, On the inside of the fuel dock, E of the fuel pumps in area marked. Member slips vary from 36' - 50'. Call 360-371-0440 See http://www.semiahmoomarina.com/moorage/

Restricted Dates:

Boater's Contact:

Contact Phone: 360-371-0440

Time Limit: 2 nights/month at recip. slip on fuel dock. 2 nights/month in member slip if available. Must have 7 night gap between the two night uses. Present member card. Fly Burgee.

Rafting: Not Allowed

Terms: Bow in, starboard tie. Water and electricity available. If arriving after 5:00pm or on Sunday call the Marina office (360) 371-0440 or on VHF 68 for information and gate and restroom code. Free showers. Free Wi-fi in the store and on the docks. See

http://www.semiahmoomarina.com/moorage/reciprocal for additional info.

Facility Comments: Views of Mt. Baker. Will receive key to facilities with \$25 deposit. Groceries & sundries. Golf courses, spa, & health club avail. Power: 30A

WiFi: Yes

Water on dock: Yes

Restrooms Yes

Showers: Yes

Alternative Mooring Options: Marina

Alternative Mooring Notes: Guest moorage available at 80Å¢/foot at Marina. Call Marina (360 371-0440 to check availability. Vacant SYC club member slips may be available. Free Wi-fi in the store and on the docks. Short dinghy ride to Blaine Marina and short walk to downtown Blaine shops and stores, including West Marine. Anchorage in Drayton Harbor.

Pleasant Harbor Yacht Club

308913 Hwy 101 Brinnon, WA 98320 USA



Club Information

Commodore Tina Tyler gttyler@comcast.net Club Contact Phone: 360-796-4611 Email: info@pleasantharboryc.net WEB page: https://www.pleasantharboryc.net

Local Area

Laundry: Yes

Restaurants: Marina Store. Galley Bistro and Pub serves Espresso,Breakfast,Pizza,Sandwiches,Soups,Burgers,Beer,Wine and much more. Come watch your favorite team on our outdoor patio.

Transportation: Jefferson Co. Transit.

Local Marine Services

Name: Phone: Pump-Out: Yes Fuel: Yes Haul-Out: No VHF Channel: 16 & 9 Chandlery: No Other Information: Euel, Pump Out

Other Information: Fuel, Pump Out & small Chandlery at end of Dock "D". Propane and Recycling available.

Region: Olympic & Hood Canal WA USA



Moorage

Moorage is with: Marina

GPS: 47° 39.732' N 122° 54.856' W

Location: On Hood Canal just 2.7 miles south of Brinnon.

Dockage: 2 Marina Slips available for reciprocal yacht club members. Must fly your club Burgee.

Restricted Dates:

Boater's Contact: Diane or Christy

Contact Phone: 360-796-4611 or 800-547-3479

Time Limit: 48 hours/month & 6 days/year. First come, first served basis. YC's with 6 or more boats get 10% moorage discount (excludes holidays),(organizing boat receives 50% moorage discount). Complimentary use of the Poolside BBQ's.

Rafting: Not Allowed

Terms: Contact Marina Office for slip assignment. \$5.00/ Night fee includes 30A service.

Facility Comments: Galley Bistro and Pub, Hot tub / pool / store. Wifi, Garbage & recycling onsite. Propane and Fuel available. Covered BBQ area behind pool can be reserved (12-4pm or 5-9pm) for \$15/reservation.

Power: 30A

WiFi: Yes

Water on dock: Yes

Restrooms Yes

Showers: Yes

Alternative Mooring Options: None

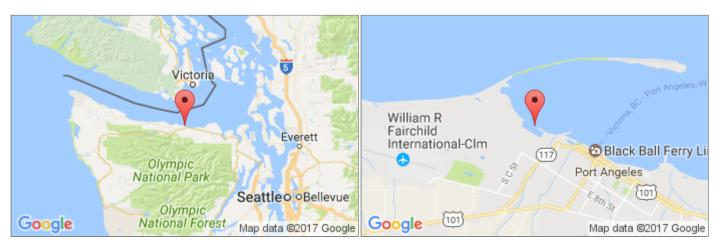
Alternative Mooring Notes: Pleasant Harbor State Park has a small dock. No Services.





Port Angeles Yacht Club

P.O. Box 692 Port Angeles, WA 98362 USA **Region:** Olympic & Hood Canal WA USA



Club Information

<u>Commodore</u>

Chris Allen <u>Club Contact</u> Phone: 360-457-4132 (Club House) Email: info@payc.org WEB page: https://www.payc.org

<u>Club House</u> Hours: Varies Comments:

Local Area

Laundry: No Restaurants: Cafe & others within walking distance Transportation: City Bus, Taxi

Local Marine Services

Name: Port Angeles Boat Yard Phone: 360-452-4444 Pump-Out: Yes Fuel: Yes Haul-Out: Yes VHF Channel: Chandlery: Yes Other Information:

Moorage

Moorage is with: Marina GPS: 48° 07.582' N 123° 27.155' W Location: Port Angeles boat haven Dockage: Slips to 50 feet and broadside to 200 feet Restricted Dates: Boater's Contact: Harbormaster Contact Phone: 360-457-4505

Reimbursement: To be reimbursed, please submit, by mail, a copy of your bill showing payment to the Port of Port Angeles Boat Haven along with a copy of your current yacht club membership card. Our mailing address is; PAYC, P.O. Box 692, Port Angeles, WA 98362

Time Limit: See PAYC.org for reciprocal info. Always contact the Port of Port Angeles Boat Haven Marina Harbormaster at (360) 457-4505 to obtain moorage. Please Present your current Yacht Club Membership Card to the Harbormaster at check in and fly your club burgee while in the harbor.

Rafting: Not Allowed Terms: Facility Comments: Power: 30A,50A WiFi: Yes Water on dock: Yes Restrooms Yes Showers: Yes Alternative Mooring Options: Anchorage,Marina Alternative Mooring Notes:



Port Ludlow Yacht Club

P.O. Box 65338 Port Ludlow, WA 98365-0338 USA **Region:** Olympic & Hood Canal WA USA



Club Information

Commodore

Anne Burrell-Smith

comcur1@plyc.com

Club Contact

Phone:

Email: comcurr1@plyc.us

WEB page: https://www.plyc.us

Club House

Hours: check our website under Wreck Room for current hours of operation

Comments: The Wreck Room is club's land-based facility. Contact the Wreck Room coordinator by email at: wreckrm1@plyc.us

Local Area

Laundry: Yes

Restaurants: The Inn at Port Ludlow's Fireside Room near for fine dining.

Transportation: we are on a bus route with service several times a day

Local Marine Services

Name:

Phone:

Pump-Out: Yes

Fuel: Yes

Haul-Out: No

VHF Channel: 16 & 68

Chandlery: No

Other Information: free wifi @ marina, store has moderate variety of supplies, there are mobile marine repair services in the area and haul out 16 miles away in Port Townsend.

Moorage

Moorage is with: Marina

GPS: 47° 55.30' N 122° 41.10' W

Location: inside east end of breakwater A

Dockage: 80' total length dock with 60' max boat length

Restricted Dates:

Boater's Contact: Marina Office

Contact Phone: 360-437-0513

Time Limit: 48 hours/30 day period w. cumulative limit 5 days/year. Moorage is available first come first served basis.

Rafting: Not Allowed

Terms: Check in at marina office - Inside of A Dock (first float) at East End of marina. No reservations. Both 30A and 50A available for a charge.

Facility Comments: Store, video rental & book exchange. Use of BBQs require permission.

Power: 30A

WiFi: Yes

Water on dock: Yes

Restrooms Yes

Showers: Yes

Alternative Mooring Options: None

Alternative Mooring Notes: Ludlow Bay is generally considered to be a very good anchorage.



Port Townsend Yacht Club

Region: Olympic & Hood Canal WA USA

P.O. Box 75 — 2503 Washington Street Port Townsend, WA 98368 USA



Club Information

Commodore

Duane Madinger PTYCcommodore@gmail.com (360) 385-5651

Club Contact Phone: (206) 683-7378 Rear Commodore Email: PTYCcommodore@gmail.com WEB page: https://http://ptyc.net

Club House

Hours: As desired by users or renters of facility Comments: Available for rental for groups up to 135 people.

Local Area

Laundry: Yes

Restaurants: Many restaurants, coffee shops, & Safeway supermarket near.

Transportation: Taxis & public transportation available to downtown area.

Local Marine Services

Name: Port of Port Townsend Boat Haven (many contractors

Phone: Call marina

Pump-Out: Yes

Fuel: Yes

Haul-Out: Yes

VHF Channel: 66A - 9 - 16

Chandlery: Yes

Other Information: Haul-out up to 300 tons. Numerous repair facilities on-site. Customs clearance is available by appointment.

Moorage

Moorage is with: Marina

GPS: 48° 06.437' N 122° 46.273' W

Location: West of Port Townsend-Keystone ferry dock. Contact by VHF as approach. Enter between rock breakwater & piling wave-break.

Dockage: 45' Slip. Second slip is seasonal June - Aug. No reserva-tions accepted..

Restricted Dates: None

Boater's Contact: Harbormaster Tami Ruby

Contact Phone: 360-385-2355 / 800-228-2803

Reimbursement: None needed

Time Limit: 1 night/month

Rafting: Not Allowed

Terms: Office next to boat launch ramp at head of fuel dock. 12 o'clock check out. Boaters are responsible to pay for their own electricity.

Facility Comments: Customs clearance by appointment. Phones near docks.

Power: 30A

WiFi: Yes

Water on dock: Yes

Restrooms Yes

Showers: Yes

Alternative Mooring Options: None

Alternative Mooring Notes: Point Hudson Marina (no reciprocity)



Sequim Bay Yacht Club

P.O. Box 1261 Sequim, WA 98382 USA **Region:** Olympic & Hood Canal WA USA



Club Information

Commodore

Ted Shanks

ual777boss@aol.com

Club Contact

Phone: 360-683-1338 (leave msg)

Email:

WEB page: https://www.sequimbayyachtclub.org

Club House

Hours: SBYC meets in main building of John Wayne Marina second Wed monthly.

Comments: SBYC uses main building of John Wayne Marina for meetings. Happy hour (5 - 7)usually on 3rd Friday of each month in club room. Visitors welcome.

Local Area

Laundry: Yes

Restaurants: Dockside Grill open for lunch & dinner (360-683-7510). Sequim has retaurants, groceries, liquor, etc.

Transportation: Bus or taxi to town of Sequim approx. 3 miles from marina.

Local Marine Services

Name: West Bay Boat approx 1.2 miles on W Sequim Bay Rd Phone: 360-683-4066

Pump-Out: Yes

Fuel: Yes

Haul-Out: No

VHF Channel: Not monitored.

Chandlery: No

Other Information:

Moorage

Moorage is with: Marina

GPS: 48° 03.881' N 123° 02.417' W

Location: West of Protection Island - 2 rigid navigation aids(one entrance light #2 and one entrance daybeacon #4, both with red triangular dayboards) mark the entrance to channel into Sequim Bay. Do not cut between these markers. In December 2015 the coast guard replaced the floating buoys with the rigid more visible daybeacons/dayboards. See 'Linked Page'.

Dockage: Vacated member slips. First come first serve. Please check in with Harbormaster for available slips. An after hours listing of any available SBYC vacated member slips is posted.

Restricted Dates: none

Boater's Contact: Harbormaster / Ron Amudson

Contact Phone: 360-460-7623 / 360-417-3440

Time Limit: 1 day/month

Rafting: Not Allowed

Terms: After hours sign-up sheets and emergency numbers are available outside harbormaster's office.Dock access is secured 5pm to 8am. An access card is available from harbormaster's office (8am to 5pm) or call (360)460-7623.

Facility Comments: Restrooms open 8 am - 10 pm. Bosun's Locker (1st floor marina bldg) has small store w ice. Brochure avail from harbormaster.

Power: 30A

WiFi: Yes

Water on dock: Yes

Restrooms Yes

Showers: Yes

Alternative Mooring Options: None

Alternative Mooring Notes: Anchorage available south of Pitship Pt. Mooring Buoys are available at Sequim Bay State Park, south of marina. Shallow draft boats can use State Park dock. State Park fees apply for buoys and dock use.



Camano Island Yacht Club

Region: Whidbey & Everett WA USA

P.O. Box 1041 - Stanwood, WA 98292 — 129 North Sunset Drive Camano Island , WA 98282 USA



Club Information

<u>Commodore</u> Jean Teague

bjteague1@netzero.com 425 501-4050

Club Contact

Phone: 360-387-3737 msg phone with who to contact

Email: info@camanoislandyachtclub.net

WEB page: https://camanoislandyachtclub.net

Club House

Hours: Brunch 2nd Sun. each mo. till noon / Dinner Next Saturday after Brunch Social hour start 5:30 pm Dinner at 7 pm. - Call for reservations. **Comments:** Beachside BBQ & picnic area / Clubhouse

avail. to rent.

Local Area

Laundry: No Restaurants: No Transportation: Island County Transit.

Local Marine Services

Name: Phone: Pump-Out: No Fuel: No Haul-Out: No VHF Channel: None Chandlery: No Other Information:

Moorage

Moorage is with: Yacht Club GPS: 48° 12.991' N 122° 32.337' W Location: Saratoga Passage on NW side Camano Island (East of Penn Cove Dockage: Dock for day use only. 2 mooring buoys 30' max. buoys **Restricted Dates:** Boater's Contact: Frank Waterworth Contact Phone: 425-231-8654 Time Limit: No over night on the dock Rafting: Not Allowed Terms: Call Frank Waterworth for information 425-231-8654 **Facility Comments:** Power: None WiFi: No Water on dock: No Restrooms Yes Showers: No Alternative Mooring Options: Mooring Balls Alternative Mooring Notes: Mooring Balls are for Reciprocal Club members.



Dagmars Yacht Club

P.O. Box 1161 Everett, WA 98201 USA

Region: Whidbey & Everett WA USA



Club Information

Commodore Kathy Watne commodore@dagmars.us +1 425 742 0868

Club Contact Phone: +1 425 337 6239 Email: commodore@dagmars.us WEB page: https://www.dagmars.us

Local Area

Laundry: Yes Restaurants: None Transportation: None

Local Marine Services

Name: Phone: Pump-Out: Yes Fuel: No Haul-Out: Yes VHF Channel: 13 Chandlery: No Other Information: Marine technician service avail. / Haul out to 38'

Moorage

Moorage is with: Marina GPS: 48° 00.753' N 122° 10.775' W Location: 2.5 miles up Snohomish R. - East at Preston Pt. -1 mile past RR bridge 37 (VHF 13 to open) on North shore. Dockage: 150' dock (side tie) Max. 3 - 5 boats **Restricted Dates:** Boater's Contact: Marina Office Contact Phone: +1 425 745 2275 Time Limit: 2 nights max Rafting: Not Allowed Terms: Max draft 4' @ low tide. Check in at marina office. Facility Comments: Mt. Ranier view. Ice, Covered BBQ pit, childrens' play area Power: 30A WiFi: No Water on dock: Yes Restrooms Yes Showers: No Alternative Mooring Options: None **Alternative Mooring Notes:**



Emerald Rose Yacht Club

P.O. Box 18432 Seattle, WA 98118 USA **Region:** Whidbey & Everett WA USA



Club Information

Commodore Robert Burns rburns1183@aol.com 425-255-1981

<u>Club Contact</u> Phone: 425-255-1981 Email: WEB page: <u>https://www.easysite.com/emeraldroseyc</u>

Local Area

Laundry: No Restaurants: Oak Harbor - 10 miles south Transportation: Island Transit - 360.678.7771

Local Marine Services

Name: Phone: Pump-Out: Yes Fuel: Yes Haul-Out: No VHF Channel: 16 / 68 Chandlery: No Other Information: Porta Potty dump on dock

Moorage

Moorage is with: Marina GPS: 48° 23.892' N 122° 37.706' W Location: Cornet Bay off the SE side of Deception Pass. Dockage: 2 boats per night per YC w. 45' maximum length **Restricted Dates:** Boater's Contact: Marina / Robert Burns Contact Phone: 360-425-7610 / 425-255-1981 Time Limit: 2 nights per year per boat - First come first served. Rafting: Not Allowed Terms: Use caution entering/leaving marina and follow the marked dredged channel into/out of the marina. Facility Comments: Provisioning supplies avail. Power: 30A WiFi: No Water on dock: Yes Restrooms Yes Showers: No Alternative Mooring Options: None

Alternative Mooring Notes:



Everett Yacht Club

Region: Whidbey & Everett WA USA

404 - 14th Street Everett, WA 98201 USA



Club Information

Commodore

Steve Simester

Club Contact

Phone: ??

Email:

WEB page: https://www.everettyachtclub.com

Club House

Hours: Wed. 6 pm bar opens w. surprise dinner, potluck, or BBQ.

Comments: Clubhouse available for rental. 425-259-0830 Katrina (facilities)

Local Area

Laundry: Yes Restaurants: Yes Transportation: Yes

Local Marine Services

Name: Harbor Marine Phone: 425-259-3285 Pump-Out: Yes Fuel: Yes Haul-Out: Yes VHF Channel: 16 Chandlery: Yes Other Information:

Moorage

Moorage is with: Yacht Club GPS: 47° 59.90' N 122° 13.20' W

Location: South side dock near fuel dock just N after enter.

Dockage: 100' total. 50' max length.

Restricted Dates: Not available during Lighted Boat Parade & Slough Cruise.

Boater's Contact: Dockmaster / Marina Office

Contact Phone: 206-409-6583 / 425-259-6001

Time Limit: 48 hours. Not available during Lighted Boat Parade & Slough Cruise.

Rafting: Allowed

Terms: Drop box at head of ramp.

Facility Comments: Phones + Recycling. Restrooms require code after 10 pm. avail from Dockmaster.

Power: 30A

WiFi:

Water on dock: Yes

Restrooms Yes

Showers: Yes

Alternative Mooring Options: Marina

Alternative Mooring Notes:



Hat Island Yacht & Golf Club

3616 Colby #316 — P.O. Box 686 Everett, WA 98201 USA



Club Information

Commodore

Phillip Spagnoli divewastate@gmail.com (425) 510-4396

Club Contact

Phone: Email: hi_sr_vicecommodore@hotmail.com WEB page: https://http://www.hiyandgc.org

Club House

Hours: Access with a member escort. **Comments:** Kitchen facilities, restrooms, showers, + ice for \$1/bag.

Local Area

Laundry: No Restaurants: No food or supplies. Pack it in, pack it out. Transportation: The island's not that big and thumbs work.

Local Marine Services

Name: Port of Everett Phone: Pump-Out: No Fuel: No Haul-Out: No VHF Channel: 16 Chandlery: No Other Information: Near Port of Everett with full services

Moorage

Moorage is with: Marina

GPS: 48° 01.227' N 122° 19.290' W

Location: Gedney Island (locally known as Hat Isl) - a few minutes NW of Port Gardner at Everett.

Dockage: 40' included for recriprocals. 60' available at \$0.70/additional ft.

Restricted Dates: Memorial, 4th, and Labor Day Weekends Restricted

Boater's Contact: Harbormaster

Contact Phone: 360-444-6656

Time Limit: 48 hours / year is free, Pay for additional time. Not avail. on holiday weekends.

Rafting: Allowed

Terms: Marina expansion is complete. Reservations are still recommended to use the reciprocal space. Spring and Fall group yachting/golf events are also possible. Call the office at 360-444-6611 to inquire.

Facility Comments: Tennis court (1/4 mile) & 9-Hole golf course. No garbage - take all garbage with you.

Power: 30A

WiFi: No

Water on dock: No

Restrooms Yes

Showers: Yes

Alternative Mooring Options: None



Milltown Sailing Association

P.O. Box 2963 — 410 14th Street Everett, WA 98203-0963 USA **Region:** Whidbey & Everett WA USA



Club Information

Commodore

Tom Buus buusts@yahoo.com 206-953-5004

200 000 0001

Club Contact

Phone: 425-259-5275

Email: http://www.milltownsailing.org/contact-us

WEB page: https://www.milltownsailing.org

Club House

Hours: Club meetings: 2nd Wednesday of every month @ 7:00 PM Open for races on weekends (see Racing Schedule) and Special Events.

Comments: Between Central and North sections of Marina, adjacent to Everett Yacht Club. Available to rent for parties.

Local Area

Laundry: Yes

Restaurants: Harbor Marine (Supplies) Fisherman's Grill (Breakfasts, Sandwiches & supplies) Anthony's Homeport Anthony's Woodfire Grill Lombardi's Scuttlebutt Brewing Co. Bluewater Organic Distilling

Transportation: Bus

Local Marine Services

Name: Port of Everett's website (Too many to list)

Phone:

Pump-Out: Yes

Fuel: Yes

Haul-Out: Yes

VHF Channel: Port monitors 16 and switches to 68.

Chandlery: Yes

Other Information: Port of Everett's website, then choose Marine services and supplys

Moorage

Moorage is with: Marina GPS: 48° 00.1' N 122° 13.3' W

Location: Guest moorage is available at the Port of Everett Marina on North Guest Dock 6, slips 1-32, located along the south wall of the North Marina. These are 40and 50-foot slips and are available on a first come, first serve basis. One slip is available each night as reciprocal moorage with MSA as host (shore power included). Slips will not be assigned; vessels may moor in any open slip when they arrive. Marina Office is located in the Waterfront Center, directly east of the North Marina.

Dockage: No reservations will be accepted. A total of 32 guest slips are available on a first come, first serve basis. Only the first applicant for reciprocal moorage will be eligible for that benefit.

Restricted Dates:

Boater's Contact: Jeff - Harbor Attendant Donna - Moorage Controller

Contact Phone: J:425-388-0668; D:425-388-0670; Marina office:425-259-6001

Time Limit: Each visiting vessel... - may visit no more than 1 day/month; - must limit each visit to 24 hours of reciprocal moorage. First come, first served.

Rafting: Not Allowed

Terms: Check with Marina Office (open 9 AM - 4 PM daily, closed noon-12:30) or complete a registration envelope (available on docks), advising that you wish to reciprocate with Milltown Sailing Association. Shore power is included with reciprocal moorage. Only the first applicant each night will be granted reciprocat moorage privileges. Guests should fly their home yacht club burgee while visiting. Marina Office requests that visitors show a valid membership card for their home yacht club, though this is not required.

Facility Comments: bbx wi-fi Showers & Laundry just east of Milltown clubhouse Power: 30A

WiFi: Yes Water on dock: Yes Restrooms Yes Showers: Yes Alternative Mooring Options: None,Marina Alternative Mooring Notes:

Mukilteo Yacht Club



P.O. Box 915 Mukilteo, WA 98275 USA **Region:** Whidbey & Everett WA USA



Club Information

<u>Commodore</u> Barbara Lamb commodore@mukilteoyachtclub.com 425-879-8707

<u>Club Contact</u> Phone: 907-444-8490 - Matt Thompson - Vice Commodore Email: myc@mukilteoyachtclub.com WEB page: <u>https://www.mukilteoyachtclub.com</u>

<u>Club House</u> Hours: Comments:

Local Area

Laundry: Yes Restaurants: Many within walking distance. Bus to casino Transportation: Community Transit

Local Marine Services

Name: Phone: Pump-Out: Yes Fuel: Yes Haul-Out: Yes VHF Channel: 16 Chandlery: Yes

Other Information: Marine supplies & maintenance facilities readily available - West Marine, Harbor Marine, etc.

Moorage

Moorage is with: Marina

GPS: 47° 59.855' N 122° 13.399' W

Location: On north guest dock 6, slips 1 thru 32 (40ft. & 50ft. slips).

Dockage: First come first serve on space available.

Restricted Dates:

Boater's Contact: Dockmaster

Contact Phone: 425-259-6001

Time Limit: 1. Up to one (1) night of moorage paid by MYC per vessel per month. 2. Up to one (1) slip per night on a first come first serve basis if space is available. 3. Up to three (3) nights per calendar

Rafting: Not Allowed

Terms: Check in with Dockmaster on arrival for moorage assignment.

Facility Comments: Cable TV available at some slips. Wi-Fi

Power: 30A

WiFi: Yes

Water on dock: Yes

Restrooms Yes

Showers: Yes

Alternative Mooring Options: Marina

Alternative Mooring Notes: Other yacht clubs also have reciprocal available at Port of Everett.



Navy Yacht Club - Everett

Region: Whidbey & Everett WA USA

P.O. Box 12217 — Meets in Everett at Knights of Columbus Hall Everett, WA 98206-2217 USA



Club Information

Commodore Rich Plumb richplumb@q.com (253) 639-3123

Club Contact Phone: N/A Email: dalemoses@aol.com WEB page: https://www.nyceinfo.org

Local Area

Laundry: Yes

Restaurants: Multiple restaurants within walking distance of marina.

Transportation: Everett Transit bus stops at Marina on West Marine View Drive.

Local Marine Services

Name: Port of Everett

Phone: 425-259-6001

Pump-Out: Yes

Fuel: Yes

Haul-Out: Yes

VHF Channel: 68

Chandlery: Yes

Other Information: Marine supplies and maintenance facilities readily available.

Moorage

GPS: 47 ° 59.85 N 122 ° 13.4 W **Location:** North Marina (12th St.), Dock 6, slips 1-32 - to starboard as you enter new marina.

Dockage: Two slips (i.e. two boats/night)

Restricted Dates: None

Moorage is with: Marina

Boater's Contact: Marina Office

Contact Phone: 425-259-6001

Reimbursement: Not applicable

Time Limit: One night per month, first come - first served

Rafting: Not Allowed

Terms: Be watchful for river current. Can use any slip not used/reserved. 53' max. length.

Facility Comments: Electricity is free for reciprocal guests!

Power: 30A,50A

WiFi: Yes

Water on dock: Yes

Restrooms Yes

Showers: Yes

Alternative Mooring Options: None

Alternative Mooring Notes: Two other yacht clubs also have reciprocals at Everett Marina (Mukilteo YC & Milltown Sailling Association). Everett YC has its own reciprocal dock north of the Marina gas dock.



Oak Harbor Yacht Club

P.O. Box 121 — 1301 SE Catalina Drive Oak Harbor, WA 98277 USA



Club Information

Commodore

Avis Berney

theyachtclub@comcast.net

Club Contact

Phone: 360-675-1314

Email: theyachtclub@comcast.net

WEB page: https://www.ohyc.org

Club House

Hours: Bar & Lounge - Open Wed. - Sat. evenings. Hours posted on Club House.

Comments: Bar & Lounge. You are welcome to attend Friday night's BBQ which is a potluck. Wednesday

steak/chicken/salmon barbeque is reservations before noon, must confirm with manager.

Local Area

Laundry: Yes

Restaurants: No; closest grocery 1 mile, downtown area about 1/2 mile; free transit on Island Transit bus, call for service to marina.

Transportation: Island County Transit (free bus service to and from marina), taxis.

Local Marine Services

Name: Oak Harbor Marina Phone: (360) 279-4575 Pump-Out: Yes Fuel: Yes Haul-Out: Yes VHF Channel: 16 Chandlery: No Other Information: Very Friendly Marina and YC

Moorage

Moorage is with: Marina

GPS: 48° 17.201' N 122° 38.020' W

Location: When approaching Oak Harbor, NW of #2 red buoy, there are several rocks that are covered at high tide. Don't cut the buoy short. Stay in the channel.

Dockage: 40' max length - 2 slips as assigned by marina.

Restricted Dates: July 7-14 for Race Week, August 18-21 for hydroplane race.

Boater's Contact: Harbor Master Chris Sublet

Contact Phone: 360-279-4575

Reimbursement: Send to OHYC, 1301 SE Catalina Ave, Oak Harbor, WA 98277

Time Limit: 2 days/month.

Rafting: Not Allowed

Terms: The reciprocal moorage is now by reimbursement, all boaters must pay the Oak Harbor Marina for moorage. The first two boats 40' and under submitting the proper documentation to the Oak Harbor Yacht Club each day will receive a reimbursement for moorage. Electricity is not eligible for reimbursement. To receive reimbursement from the Oak Harbor Yacht Club, please submit (1) a copy of your paid moorage receipt, (2) a copy of your current valid yacht club membership card, and (3) a self-address stamped envelope to OHYC, 1301 Catalina Dr, Oak Harbor, WA 98277. OHYC will send a reimbursement check to the first two reciprocal boats per visit. Visiting vessels are limited to two consecutive nights. There is no longer a designated reciprocal moorage area, please contact the Oak Harbor Marina for slip assignments.

Facility Comments: Gate Key. Free mobile pump-out on Thursdays. Power: 30A

WiFi: Yes

Water on dock: Yes

Restrooms Yes

Showers: Yes

Alternative Mooring Options: Anchorage

Alternative Mooring Notes: Free mobile pump-out on Thursdays.



Shelter Bay Yacht Club

1000 Shoshone Drive LaConner, WA 98257 USA **Region:** Whidbey & Everett WA USA



Club Information

Commodore

Jim Barrett commodore@shelterbayyachtclub.org 206-930-3607

<u>Club Contact</u> Phone: 360-770-4553 - Recriprocal Chairman Email: WEB page: https://http://www.shelterbayyachtclub.org

Club House Hours: For Residents Comments: Shelter Bay Community Center

Local Area

Laundry: No Restaurants: Yes In La Conner Transportation: Dinghy or walk to town

Local Marine Services

Name: Phone: Pump-Out: Yes Fuel: Yes Haul-Out: Yes VHF Channel: Chandlery: Yes Other Information: Fuel and Pump Out at La Conner Marina

Moorage

Moorage is with: Marina

GPS: 48° 22.862' N 122° 30.792' W

Location: S of Rainbow Bridge on West side of Swinomish Channel in LaConner. Go straight in waterway till see 5 large docks. A is to right, E is to far left. Add'l slips on F to J which are left when 1st enter.

Dockage: 45' max length - Available slips - \$3/day utility fee.

Restricted Dates:

Boater's Contact: Recorded message of slips available

Contact Phone: 360-466-2680

Time Limit: 2 days in ten

Rafting: Not Allowed

Terms: Call 360-466-2680 to hear list of available slips. Drop Box @ marina restroom bldg.. First come, first serve. There is 2nd reciprocal registration station at head of H dock.

Facility Comments: Restrooms at head of C dock via code in phone msg. No use of facility beyond marina. Long term moorage available in the Shelter Bay Community Marina. Please call 360-466-3805 for rates and details

Power: 30A

WiFi: No

Water on dock: Yes

Restrooms Yes

Showers: Yes

Alternative Mooring Options: Marina

Alternative Mooring Notes: Please do NOT tie to any slip not listed on the recorder. La Conner Marina is at the North End of La Conner on the East Side of the Channel



Swinomish Yacht Club

P.O. Box 602 — 310 North 1st Street LaConner, WA 98257 USA **Region:** Whidbey & Everett WA USA



Club Information

Commodore

Bob Davisson

commodore@swinomishyachtclub.org

Club Contact

Phone: 360-466-4902

Email: info@swinomishyachtclub.org

WEB page: https://http://www.swinomishyachtclub.org/?page_id=319

Club House

Hours: Special Swinomish Yacht Club Events or Private Party Event Rental Only. No daily hours.

Comments: Located in the picturesque town of LaConner, Washington, the clubhouse is an excellent venue for weddings/receptions, business luncheons, reunions, meetings, or any other gathering that requires a lar

Local Area

Laundry: Yes

Restaurants: Many restaurants, shops, galleries, boutiques, & museums in La Conner.

Transportation: LaConner within walking distance.

Local Marine Services

Name: Phone: Pump-Out: Yes Fuel: Yes Haul-Out: Yes VHF Channel: 66A Chandlery: Yes Other Information: Numerous boating services available.

Moorage

Moorage is with: Marina

GPS: 48° 23.714' N 122° 29.790' W

Location: Reciprocal dock is inside La Conner Marina's South Basin visitors' dock - West side of dock. Enter marina just S of fuel dock & turn S.

Dockage: 110' of dock - no restriction on boat length. Use caution and be courteous if you are over 50' please.

Restricted Dates:

Boater's Contact: Dock Master Brent Malone on "Fish Tales"

Contact Phone: 360-466-7418 / 360-466-3118

Reimbursement: none

Time Limit: 1st night is \$5. Pay 2nd night at port rate, see our info sheet at the dock. Approx \$.50 per foot. (subject to update and season) First come, first served.

Rafting: Not Allowed

Terms: **Swift Current at Dock** /Register at head dock inside gate. You must fly your yacht clubs burgee, and you must have a valid reciprocal yacht club membership card

Facility Comments: Garbage & recycling on site. WiFi Internet is provide by the La Conner marina at no charge.

Power: 30A

WiFi: Yes

Water on dock: Yes

Restrooms Yes

Showers: Yes

Alternative Mooring Options: Marina

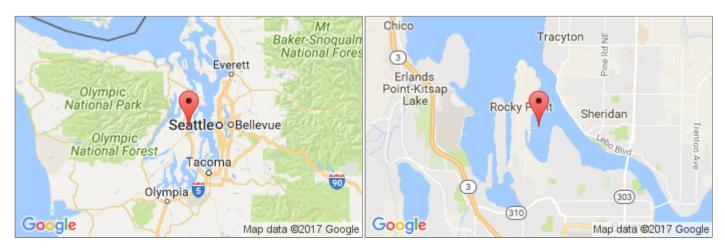
Alternative Mooring Notes: Paid guest moorage is also available at marina if reciprocal moorage is full. Reciprocal clubs are at a reduced rate. You must notify the Port when paying.



Bremerton Yacht Club

2700 Yacht Haven Way NW Bremerton, WA 98312 USA

Region: Puget Sound North WA USA



Club Information

<u>Commodore</u> Dan Saikkonen sailboat46@gmail.com 360-633-0778

Club Contact

Phone: 360-479-2662

Email: bremertonyc@comcast.net

WEB page: https://www.bremertonyachtclub.org

Club House

Hours: Tues to Thursday 9:00 to 5:00. Friday 9:00 to 7:00. Saturday 9:00 tp 3:00 Subject to change **Comments:** and use of the lounge area. Store w snacks (open during normal club hours).

Local Area

Laundry: No Restaurants: Small clubhouse store. Transportation:

Local Marine Services

Name: Phone: Pump-Out: Yes Fuel: No Haul-Out: No VHF Channel: Chandlery: Yes Other Information: Some marine supplies at their store.

Moorage

Moorage is with: Yacht Club

GPS: 47° 35.29' N 122° 39.75' W

Location: Bremerton Phinney Bay - South side of Port Washington Narrows which connects Sinclair Inlet (Bremerton) to Dyes Inlet (Silverdale).

Dockage: 250 feet on the east edges of main N/S dock and can accommodate yachts up to 60 ft in length.

Restricted Dates:

Boater's Contact: Caretakers in Club House

Contact Phone: 360-479-2662

Time Limit: 2 weeks of moorage per calander years, with the first 3 days of free moorage, \$5/day after first 3 days. There is a \$3/day per power cord.

Rafting: Allowed

Terms: Guest dock between 3 strings of covered moorage against East side of N-S dock. Register is in the shack at end of pier

Facility Comments: A key card is needed for the docks and facilities. It can be gotten at the pier shack. Free bag of ice, There is a store in club house, There is a small park adjacent to the yacht club with a shelter

Power: 30A

WiFi: Yes

Water on dock: Yes

Restrooms Yes

Showers: Yes

Alternative Mooring Options: Anchorage

Alternative Mooring Notes: Anchorage in Phinney Bay



Brownsville Yacht Club

9790 Ogle Road NE, Box 16 Bremerton, WA 98311 USA Region: Puget Sound North WA USA



Club Information

Commodore Carolyn Thomas commodore@brownsvilleyachtclub.org Club Contact Phone: (360) 447-8715 Email: info@brownsvilleyachtclub.org WEB page: https://brownsvilleyachtclub.org

Club House

Hours: Sun thru Thur 8am to 12pm, Fri and Sat 8am to 2am by rental only

Comments: Rentals available in advance for groups up to 71 people.

Local Area

Laundry: Yes

Restaurants: Host Boat Concierge Services (Hosts - 360 674 6663) Brownsville Marina a Public Port with Boat launch, park, pavilion, propane, 8am to 5pm phone 360 692 5498 Brownsville Marina Fuel Dock open 830am to 430pm. Brownsville Deli & Diner 8am to 8pm closed mondays. (Phone 360 692 4127) Free WIFI Ask host boat or marina office for password Daily Stop (Brownsville Store), 630am to 8pm weekdays, 8am to 8pm weekends. Phone 360 692 2073 Sweeney's Country Style Meats and Seafood,9am to 5pm weekdays, 10am to 3pm Saturdays. Phone 360 692 8802 Rustic Pea Pod Antiques (about 1/2 mile walk or drive)

Transportation: Taxi

Local Marine Services

Name: Brownsville Marina (Port of Brownsville)

Phone: 360 692 5498

Pump-Out: Yes

Fuel: Yes

Haul-Out: No

VHF Channel: 16 & 66A

Chandlery: No

Other Information: Fuel at end of "A" dock. Pump-out at enterance to marina on south end of Breakwater & on main dock.

Moorage

Moorage is with: Marina

GPS: 47° 39.10' N 122° 36.65' W

Location: Burke Bay - on Port Orchard Passage between Bremerton + Keyport.

Dockage: 90' breakwater moorage space. Max 2 boats/day. Also BVYC member slips when vacant and available, limits as noted apply.

Restricted Dates:

Boater's Contact: Port Office

Contact Phone: 360-692-5498

Time Limit: 2 days/mo. 4 days/year - but free reciprocal only available until BVYC has reached its monthly payment limit to Port of Brownsville, or if vacant member slip is available.

Rafting: Not Allowed

Terms: Reciprocal forms at port office. Visitor responsible for electrical fees.

Facility Comments: Garbage & recycle onsite. Propane available. Diesel and Gas onsite.

Power: 30A

WiFi:

Water on dock: Yes

Restrooms Yes

Showers: Yes

Alternative Mooring Options: Anchorage, Marina

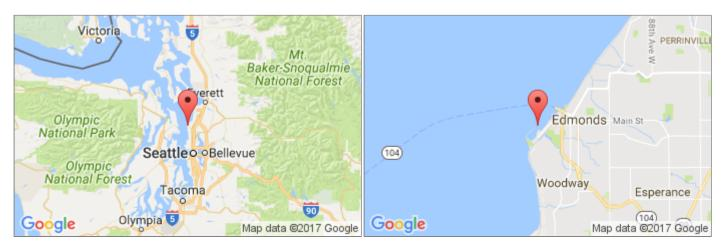
Alternative Mooring Notes: Anchor to SE of Marina in Grahn's Cove. Careful of a N wind.



Corinthian Yacht Club of Edmonds

Region: Puget Sound North WA USA

CYCE P.O. Box 481 Edmonds, WA 98020 USA



Club Information

Commodore Alan Blodgett Club Contact Phone: 206-542-5727 Email: cycedmonds@gmail.com WEB page: https://cycedmonds.org

Local Area

Laundry: Yes Restaurants: Yes Transportation: Shuttle Van service.

Local Marine Services

Name: Phone: Pump-Out: Yes Fuel: Yes Haul-Out: Yes VHF Channel: 69 Chandlery: Yes

Other Information: No retail chandlery nearby. Port has van service.Small inventory of marine parts at Edmonds Auto. Stainless steel fasteners at Edmonds hardware.

Moorage

Moorage is with: Marina GPS: 47° 48.560' N 122° 23.495' W Location: Use Guest Dock at Port of Edmonds

Dockage: 2 boats per night.

Restricted Dates:

Boater's Contact: Dockmaster

Contact Phone: 425-775-4588

Time Limit: 1 night, 2 times/year.

Rafting: Allowed

Terms: First come first serve. Mail rebate system.\$40 maximum per stay. Not available the first weekend of October/ Foulweather Bluff Race. For reimbursement send copy of receipt and current membership card to CYCE / POB 481 / Edmonds, WA 98020

Facility Comments: Laundry nearby. No chandlery or hardware store within walking distance.

Power: 30A

WiFi: Yes

Water on dock: Yes

Restrooms Yes

Showers: Yes

Alternative Mooring Options: None Alternative Mooring Notes:



Eagle Harbor Yacht Club

P.O. Box 10905 Bainbridge Island, WA 98110 USA Region: Puget Sound North WA USA



Club Information

Commodore Linnea McNair (2017) Club Contact Phone: Email: info@eagleharboryachtclub.com WEB page: https://eagleharboryachtclub.com

Local Area

Laundry: Yes

Restaurants: Restaurants & Winslow shopping are within easy walking distance. The Bainbridge Island Historical Museum and the Bainbridge Island Museum of Art are pleasant visits, KiDiMu (kid's museum) is fun for younger children, all are located in Winslow.

Transportation: Ferry to Seattle is an easy walk through Waterfront Park or the business district.

Local Marine Services

Name: Phone: Pump-Out: Yes Fuel: No Haul-Out: No VHF Channel: 9 Chandlery: Yes

Other Information: Pump-Out requires marina staff assistance.

Moorage

Moorage is with: Marina

GPS: 47° 37.226' N 122° 31.243' W

Location: Assigned by Marina Manager.

Dockage: 50'. Availability is on a "first come" basis; reservations are not accepted.

Restricted Dates:

Boater's Contact: Dave LaFave - Marina Mgr.

Contact Phone: 206-842-4202

Time Limit: 1 night free. 1 boat per night. One visit per member per 30 days. Additional nights may be purchased from marina.

Rafting: Not Allowed

Terms: Upon entering the Middle Harbor (west of green buoy No.5) telephone or radio for availability, slip assignment and directions. Electricity is included; there is no extra charge.

Facility Comments: Winslow Wharf Marina (free) WiFi.

Power: 30A,50A

WiFi: Yes

Water on dock: Yes

Restrooms Yes

Showers: Yes

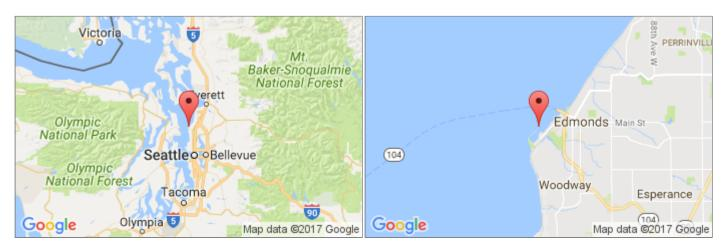
Alternative Mooring Options: Anchorage, Marina



Edmonds Yacht Club

326 Admiral Way, suite 100 — First Floor Edmonds, WA 98020 USA

Region: Puget Sound North WA USA



Club Information

Commodore

Alan Smith Commodore@edmondsyachtclub.com 206-819-3417

Club Contact

Phone:

Email: Rear-Commodore@edmondsyachtclub.com WEB page: https://www.edmondsyachtclub.com

Club House

Hours:

Comments: The Clubhouse is open to all reciprocal boaters during member functions when a current membership card is shown. At other times, the Clubhouse is rented for private events. Contact the Rear Commodor

Local Area

Laundry: Yes

Restaurants: Waterfront shops, parks, fishing pier, several excellent restaurants and city museum nearby

Transportation: Courtesy van service into Edmonds 9 - 5 pm daily.

Local Marine Services

Name: Phone: Pump-Out: Yes Fuel: Yes Haul-Out: Yes VHF Channel: 69 & 16 Chandlery: No Other Information: 50 ton Travel Lift, Small Boat lift & Do-It-Yourself Work Yard.

Moorage

Moorage is with: Marina

GPS: 47° 48.569' N 122° 23.518' W

Location: End of "N" Dock on East side, slips N-32, N-34, N-36. 124' of linear space. One or more slips may be rented for Oct-May and marked "reserved".

Dockage: 124' of linear Dock Space, rafting NOT allowed.

Restricted Dates:

Boater's Contact: Port / David Howard

Contact Phone: 425-775-4588 / 425-774-0549

Time Limit: 48 hours every 7 days, \$5/day.

Rafting: Not Allowed

Terms: Complete the form located at the Reciprocal moorage box on the lamppost near N-32. If using power, place \$5/night in the envelope with your registration and then in the box. Register at the Port of Edmonds Marina office for a dock key (may require deposit). Gate is open during daylight hours.

Facility Comments: Limited groceries, tackle, & bait available. 2 popular beaches near. Artificial reef for diving near.

Power: 30A

WiFi: Yes

Water on dock: Yes

Restrooms Yes

Showers: Yes

Alternative Mooring Options: Marina

Alternative Mooring Notes: Guest moorage at Port of Edmonds. regular guest moorage rates apply.



Kingston Cove Yacht Club

P.O. Box 81 — 25864 Washington Blvd. Kingston, WA 98346-081 USA





Club Information

Commodore

Tony Clark

Club Contact

Phone: 360-297-3371

Email: info@kcyc.org

WEB page: https://http://kcyc.org

Club House

Hours: Friday 6 - 9 pm. Happy Hour Comments: Avail. for rent. Questions 360-297-3371 or remtal manager Katherine Klint at West Sound Services 360-297-5290.

Local Area

Laundry: Yes

Restaurants: Yes

Transportation: Electric Car available for guests at Port of Kingston.

Local Marine Services

Name: Port of Kingston Phone: 360-297-3545 Pump-Out: Yes Fuel: Yes Haul-Out: No VHF Channel: 65 Chandlery: No Other Information: Electric Car available for checkout

Moorage

Moorage is with: Marina

GPS: 47° 47.50' N 122° 29.70' W

Location: The reciprocal slips (G-5 & G-6) at the foot of the guest dock are available to members of bona fide yacht clubs that have an established reciprocal relation with the Kingston Cove Yacht Club from May 1 to September 30. (One slip may be sublet for winter moorage from October 1 to April 30

Dockage: (2) 50' Slips for 2 - 4 boats. First come, first serve.

Restricted Dates: October 1st to April 30th

Boater's Contact: Harbormaster / Nancy Payne

Contact Phone: (360) 297-3545

Time Limit: first night \$4.00; Subsequent nights \$4.00 Plus \$.30/ft for up to 3 consecutive nights.

Rafting: Not Allowed

Terms: Register at Port Office after docking. Will receive combination to restroom & laundry facilities.

Facility Comments:

Power: 30A

WiFi: Yes

Water on dock: Yes

Restrooms Yes

Showers: Yes

Alternative Mooring Options: Mooring Balls, Anchorage, Marina

Alternative Mooring Notes: Mooring balls available North of ferry dock Anchorage available in Appletree Cove. Guest docks at Port of Kingston.



Port Madison Yacht Club

P.O. Box 10002 Bainbridge Island , WA 98110 USA Region: Puget Sound North WA USA



Club Information

Commodore

Jim Laws

Club Contact

Phone: 206-842-8826 phone available in clubhouse for local use

Email: info@portmadisonyc.org

WEB page: https://portmadisonyc.org

Club House

Hours: Comments: Kitchen & deck with BBQ

Local Area

Laundry: No

Restaurants: No restaurants or stores near.

Transportation: Local bus service during commuter hours - Kitsap transit.

Local Marine Services

Name: Phone: Pump-Out: No Fuel: No Haul-Out: No VHF Channel: None monitored Chandlery: No Other Information: Moorage

Moorage is with: Yacht Club

GPS: 47° 42.034' N 122° 31.744' W

Location: Port Madison on N end of Bainbridge Island Halfway into the bay west of Seattle YC outstation. Watch depth at low tide.

Dockage: 100' guest dock. 110 volt power for use only while boat occupied.

Restricted Dates:

Boater's Contact: Langley Gace

Contact Phone: 206-947-1483 - Club yearbook in registration box

Time Limit: 2 consecutive days. No reservations. Tie up and sign guest book.

Rafting: Allowed

Terms: To approach guest dock pass around the west end of their docks to the long dock on the inside of the finger piers.

Facility Comments: 110 Volt power not for overnight usage - used for hand tools only.

Power: 15A

WiFi: No

Water on dock: Yes

Restrooms Yes

Showers: No

Alternative Mooring Options: Anchorage



Port Orchard Yacht Club

P.O. Box 3 Port Orchard, WA 98336-0003 USA

Region: Puget Sound North WA USA



Club Information

Commodore Gregory Perkins

(253) 235-1957

Club Contact

Phone: 360-876-9010

Email: secretary@poyc.org

WEB page: https://www.poyc.org

Club House

Hours:

Comments: Free use of clubhouse and Sweany's Place by pre-arrangement. Covered BBQ area. Feel free to join in during any club activities.

Local Area

Laundry: Yes

Restaurants: Port Orchard restaurants (casual & fine dining), bakery, microbrewery pubs, & shops approximately 10 minute walk. Local ferry service available from Port Orchard to Bremerton waterfront area and shops

Transportation:

Local Marine Services

Name:

Phone:

Pump-Out: Yes

Fuel: Yes

Haul-Out: Yes

VHF Channel: Not monitored

Chandlery: Yes

Other Information: POYC is flanked by 2 full-service marine repair facilities.

Moorage

Moorage is with: Yacht Club

GPS: 47° 32' 25" N 122° 38' 45" W

Location: Sinclair Inlet - South side - across from Bremerton Navy Base.

Dockage: 3 slips; ""M-24"(SE corner, Adjacent to D Dock, 60 feet,less than 5'at MLLW,) ;"E1"(SW corner, adjacent to common cover, 10'X32'); "M15"(enter from N, adjacent to brow, 20'X60',less than 5'at MLLW).

Restricted Dates:

Boater's Contact: POYC members listed in the M-Dock registration kiosk area

Contact Phone: 360-876-9010

Time Limit: First 3 days/stay is free. \$5/day additional days with officer approval - up to 14 days/year. 30 Amp Power -\$3/day Reservations are required for special event group cruise-ins.

Rafting: Not Allowed

Terms: The registration/Gate Card Box is located on M dock just north of the main brow. Contact any of persons listed for assistance or gate key.

Facility Comments: Phone, ice & garbage.

Power: 30A

WiFi:

Water on dock: Yes

Restrooms Yes

Showers: Yes

Alternative Mooring Options: None



Poulsbo Yacht Club

Region: Puget Sound North WA USA

18129 Fjord Drive NE - Suite T Poulsbo, WA 98370 USA



Club Information

Commodore

Lisa Conrad

Commodore@poulsboyc.org

Club Contact

Phone: 360-779-3116 (Mon & Wed only)

Email: poulsboyc@gmail.com

WEB page: https://poulsboyc.org

<u>Club House</u> Hours: Comments:

Local Area

Laundry: Yes

Restaurants: In downtown Poulsbo - about 4 blocks from clubhouse.

Transportation:

Local Marine Services

Name:

Phone:

Pump-Out: Yes

Fuel: Yes

Haul-Out: No

VHF Channel:

Chandlery: No

Other Information: Fuel at Port of Poulsbo (1/3 mile N of YC marina) - 360-779-3505.

Moorage

Moorage is with: Yacht Club

GPS: 47° 43.6 N 122° 38.3 W

Location: Second marina on Starboard side as you enter Liberty Bay.

Dockage: 225' Inside of breakwater.

Restricted Dates:

Boater's Contact: Linda Loux, Dennis Prasch (Dockmasters)

Contact Phone: 206-713-1609, 360-689-3566

Time Limit: One 24 hour stay/quarter for \$5 fee. The second through fourth nights are \$.50/foot. Recip fee includes one 30 amp hookup. No reservations. First come first served.

Rafting: Not Allowed

Terms: Kiosk on "C" Dock. Additional electrical connection are an additional \$5 per day. If a boat pulls in and needs the use of one of the 2 receptacles, the first boat must relinquish one of the 2 receptacles.

Facility Comments: Washroom & showers in reciprocal areas of clubhouse. Ice (\$1/bag), dock carts. Entrance cards available. Garbage & recycling north end parking lot.

Power: 30A

WiFi: No

Water on dock: Yes

Restrooms Yes

Showers: Yes

Alternative Mooring Options: None

Roche Harbor Yacht Club

P.O. Box 94426 Seattle, WA 98124 USA Region: Puget Sound North WA USA



Club Information

Commodore

Lynn Sipkens commodore@rhyc.org 206-436-9217

Club Contact

Phone: 253-225-0215 (Thomas Miner)

Email: rearcommodore@rhyc.org

WEB page: https://www.rhyc.org

Local Area

Laundry: Yes

Restaurants: Short walk to restaurants, many other shops & 24-hr. banking. Waterfront Park has festivals, events, music. Naval museum near.

Transportation: Buses near. Next to ferry terminal to Seattle & Port Orchard.

Local Marine Services

Name: Phone: Pump-Out: Yes Fuel: Yes Haul-Out: No VHF Channel: 66A Chandlery: No Other Information:

Moorage

Moorage is with: Marina

GPS: 47° 33.688' N 122° 37.348' W

Location: Check in at the Port of Bremerton Harbormaster's office & request RHYC recripr. moorage.

Dockage: 80 ft of dock space for up to 2 boats max. per night paid by RHYC. Marina accepts boats over 80 ft, owner/user responsible for extra costs.

Restricted Dates:

Boater's Contact: Harbormaster

Contact Phone: 360-373-1035 / 1-800-547-3661 (after hours)

Time Limit: Moorage first come first serve basis, no reservations accepted. Each boat max. stay is 2 night's per month. Maximum of 2 boats per night with combined max. moorage paid of 80 ft.

Rafting: Not Allowed

Terms: Harbormaster will collect for power & extras.

Facility Comments: Restrooms etc next to harbormaster's office. Wi Fi available

Power: 50A

WiFi: Yes

Water on dock: Yes

Restrooms Yes

Showers: Yes

Alternative Mooring Options: Marina



Seabacs Yacht Club (Boeing Co.)

P/O Box 3707, M/S 4H-58 Seattle, WA 98124 USA Region: Puget Sound North WA USA



Club Information

Commodore

Patrick Forbes

patbbbb@comcast.net (360) 668-3190

Club Contact

Phone: Any Club Officer - Recipr. Chair Craig Waffle 352 631-3020

Email: majwaffle@yahoo.com

WEB page: https://http://www.seabacs.com

Local Area

Laundry: Yes Restaurants: Cafe/Deli in port office building. No others within walking distance.

Transportation:

Local Marine Services

Name: Phone: Pump-Out: Yes Fuel: Yes Haul-Out: No VHF Channel: Chandlery: No Other Information: Full service marina.

Moorage

Moorage is with: Marina

GPS: 47° 39.10' N 122° 36.80' W

Location: On Kitsap Peninsula about 4 miles South of the Agate Pass bridge & 7 milels North of Bremerton.

Dockage: Several 100' of side tie & some 40' slips on marina breakwater.

Restricted Dates:

Boater's Contact:

Contact Phone: 360-692-5498

Time Limit: 2 nights - 1 time/month. Visitor pays for electricity if used.

Rafting:

Terms: On guest dock. Max 2 boats/night. Max 40' boat length.

Facility Comments: Restrooms on guest docks. Add'I restrooms & showers at main marina building. Picnic area & Pavillion available.

Power: 30A

WiFi:

Water on dock: Yes

Restrooms Yes

Showers: Yes

Alternative Mooring Options: None

Sinclair Inlet Yacht Club

P.O. Box 1197 Port Orchard, WA 98366 USA

Region: Puget Sound North WA USA



Club Information

<u>Commodore</u> Richard Tossey sinclairinletyachtclub@gmail.com 253-312-7884

Club Contact Phone: 802-375-SIYC Email: Sinclairinletyachclub@gmail.com WEB page: https://sinclairinletyachtclub.com

Local Area

Laundry: Yes

Restaurants: Several restaurants, shops, groceries, movies, library, US Post Office and and other businesses are located adjacent to marina in downtown Port Orchard.

Transportation: Public bus service at dock side along with, foot ferry service to Bremerton/Washington State Ferry (to/from Seattle) and taxi service.

Local Marine Services

Name: Phone: Pump-Out: Yes Fuel: Yes Haul-Out: Yes VHF Channel: VHF 66A Chandlery: Yes

Other Information: Full service repair yards located close by

Moorage

Moorage is with: Marina GPS: 47° 32.69 N 122° 38.37 W

Location: Port Orchard Marina

Dockage: See Moorage Details below:

Restricted Dates:

Boater's Contact: Marine Office

Contact Phone: 360-876-5535 / 1-800-547-3661 After hours, non-emergency answering service: -800-547-3661

Time Limit: 24 consecutive hours,once in a 60-day period. Up to 3 boats from the same yacht club will be granted reciprocal moorage in any 24 consecutive hours. (See Added information in Alternative Mooring Notes

Rafting:

Terms: Port Orchard Marina Guest Moorage includes both sides of Dock G 40ft slips and 1500 feet dock space inside East & North breakwater docks or outside breakwater docks see marina layout map.

Facility Comments: Check Port Orchard Marina webpage for updated local information regarding waterfront festivals and other events

Power: 30A,50A

WiFi: Yes

Water on dock: Yes

Restrooms Yes

Showers: Yes

Alternative Mooring Options: Marina

Alternative Mooring Notes: Reciprocal moorage is for 24 consecutive hours, once in a 60-day period. Up to 3 boats from the same yacht club will be granted reciprocal moorage in any 24 consecutive hours. Not more than 6 boats will be granted Club moorage in any 24 consecutive hours. Not more than 10 boats will be granted club moorage in any month.



West Seattle Yacht Club

P.O. Box 16095 Seattle, WA 98116 USA

Region: Puget Sound North WA USA



Club Information

Commodore

Julie Ethier 253-631-3737

Club Contact Phone: 206-356-7130 Scott Email: westseattleyachtclub@gmail.com WEB page: https://www.westseattleyachtclub.org

Local Area

Laundry: Yes Restaurants: No Transportation:

Local Marine Services

Name: Phone: Pump-Out: Yes Fuel: Yes Haul-Out: No VHF Channel: Chandlery: No Other Information:

Moorage

Moorage is with: Marina

GPS: 47° 39.10' N 122° 36.65' W

Location: Burke Bay on western shore of the Port Orchard Waterway between Poulsbo + Bremerton - Guest Dock.

Dockage: 2 slips

Restricted Dates:

Boater's Contact:

Contact Phone: 360-692-5498

Time Limit: 2 slips available per night. Rafting is permitted. 1 night. Maximum per yacht club is 4 boats/month.

Rafting: Not Allowed

Terms: Tie up at guest dock & check in with Harbormaster

Facility Comments:

Power: 30A

WiFi: Yes

Water on dock: Yes

Restrooms Yes

Showers: Yes

Alternative Mooring Options: Marina

Alternative Mooring Notes: Colocated with Brownsville Marina



Carling Yacht Club

PO BOX 271 Tacoma, WA 98401 USA

Region: Puget Sound South WA USA



Club Information

<u>Commodore</u> Sharon Jobin spabeeutiful@gmail.com 253-797-4345

Club Contact Phone: Ellen Parks 253-370-4088 Email: webmaster@carlingyachtclub.com WEB page: https://www.carlingyachtclub.com

Local Area

Laundry: No

Restaurants: Trillium winery will pick you up for tours. Lulu's Home port Restaurant will deliver to Marina 253-884-3013 Menu available at registration station.

Transportation:

Local Marine Services

Name: Phone: Pump-Out: No Fuel: No Haul-Out: No VHF Channel: Chandlery: No Other Information:

Moorage

Moorage is with: Marina GPS: 47° 12.56' N 122° 45.31' W

Location: guest moorage marked by yellow bullrail.

Dockage: 80' dock on First Come First Serve basis.

Restricted Dates:

Boater's Contact:

Contact Phone: 253-884-5137

Reimbursement: Pay Dock master directly. Mooring reimbursable excluding power. Submit receipt with proof of membership in your club to Reciprocal Manager Ellen Parks 4605 125th Ave Ct E. Edgewood, WA 98372

Time Limit: 1/visit/year. submit receipt within 30 days of visitation

Rafting: Required

Terms: 80' per week First come first served - No reservations accepted. Rafting is mandatory

Facility Comments: Sani-cans. Dog walk area. New gangway for dock.

Power: 30A

WiFi: Yes

Water on dock: Yes

Restrooms Yes

Showers: No

Alternative Mooring Options: Anchorage



Corinthian Yacht Club of Tacoma

Region: Puget Sound South WA USA

5624 Marine View Drive Tacoma, WA 98422 USA



Club Information

Commodore

Kenneth St. John kennethstjohn@gmail.com (253) 651-9865

Club Contact Phone: Email: kennethstjohn@gmail.com WEB page: https://www.cyct.com

Local Area

Laundry: Yes Restaurants: Lots of shops, restaurants, taverns, museums, etc near.

Transportation: Trolly & buses.

Local Marine Services

Name: Phone: Pump-Out: Yes Fuel: Yes Haul-Out: Yes VHF Channel: 78 Chandlery: No Other Information:

Moorage

Moorage is with: Marina

GPS: 47° 14.772' N 122° 25.951' W

Location: on the Foss Waterway in downtown Tacoma - Dock Street Marina - all way down on west (In front of the Glass Museum).

Dockage: Max 2 boats reciprocal .

Restricted Dates:

Boater's Contact: marina office / after hours

Contact Phone: 253-572-2524 / 253-250-1906

Time Limit: Up to 1 night/month and 2 nights/calendar year. Reciprocal limited to 2 slips/night. Make your reservations with marina or First Come First Served.

Rafting: Not Allowed

Terms: Pay marina & get reimbursed up to 50 ft in length. Submit paid receipt with copy of yacht club membership to CYCT Tacoma at 5624 Marine View Drive, Tacoma, WA 98422. Power not reimbursed.

Facility Comments: Broadband Xpress at dock.

Power: None, 30A, 50A

WiFi: Yes

Water on dock: Yes

Restrooms Yes

Showers: Yes

Alternative Mooring Options: None



Day Island Yacht Club

2120 91st Avenue West University Place, WA 98466 USA Region: Puget Sound South WA USA



Club Information

Commodore

Joe Bales jandsbales@wamail.net 253-565-5968

Club Contact

Phone: 253-565-3777

Email: info@dayislandyc.org

WEB page: https://www.dayislandyc.org

Club House

Hours:

Comments: Light House Lounge w. pool + games tables, large screen TV w DVD player, & book exchange. Covered picnic tables on the spacious deck with view of The Tacoma Narrows and the Tacoma Narrows Bridge.

Local Area

Laundry: No

Restaurants: NEW restaurant "Dock 19' good food just 1 Block North to Narrows Marina. New Brewery and Tap Room North West Brewery at same location. Steamer's (seafood) & Titlow Beach Tavern approx 1/4 mile walk.Great Golfing at Chambers Bay Links a short taxi ride away.

Transportation: Short bus/taxi ride or 1 1/2 mile walk to major shopping center w grocery + drug stores, theater, bowling, restaurants + laundry facilities. Bus/Taxi schedules avail at head of pier in phone booth.

Local Marine Services

Name: Aaron's Marine Service

Phone: 253-564-1644

Pump-Out: Yes

Fuel: No

Haul-Out: No

VHF Channel: Not Monitored

Chandlery: Yes

Other Information: Fishing supplies + other marine maintenance and services within walking distance.

Moorage

Moorage is with: Yacht Club

GPS: 47° 14.301' N 122° 33.662' W

Location: 1 mile S of Narrows Bridge. Entrance restricted until there is a + 4 foot tide. Stay in channel to West side. There is a water depth marker on the East side of the basin as you enter the Day Island Lagoon. Keep it to your Port side on entry by the boathouses. Then keep the 3 green day marks to port on entry to the recip dock.

Dockage: 120' total - max 4 boats

Restricted Dates:

Boater's Contact: Caretaker Dale Moss

Contact Phone: 509-304-8812 (cell) or 253-564-7357 (home)

Reimbursement: None Required

Time Limit: 2 nights / month / year

Rafting: Allowed

Terms: Tie up and contact Caretaker Dale located in Apartment on the Ground Floor of the Club House,to sign in. Both 20A and 30A shorepower available. Yellow line on dock indicates low water at Low Tide. Pump Out station available on dock.

Facility Comments: Gate/Clubhouse card \$10 deposit. Register withCaretaker - also get code to bathroom and Showers, both of which are located in Clubhouse basement. Information on Wi Fi access. Fresh water washdown. Tid

Power: 20A,30A WiFi: Yes Water on dock: Yes Restrooms Yes Showers: Yes Alternative Mooring Options: None



Des Moines Yacht Club

P.O. Box 13004 — 22737 Marine View Drive S. Des Moines, WA 98198-1001 USA

Region: Puget Sound South WA USA



Club Information

<u>Commodore</u> Brian Wood brian4air@hotmail.com 253-335-8336

Club Contact Phone: 206-878-7220 Email: WEB page: https://www.desmoinesyachtclub.com

<u>Club House</u> Hours: Comments: Lounge w kitchenette available

Local Area

Laundry: Yes Restaurants: Yes Transportation:

Local Marine Services

Name: Phone: Pump-Out: Yes Fuel: Yes Haul-Out: Yes VHF Channel: Chandlery: No

Other Information: Club Docks located in the Des Moines Marina -South

Moorage

Moorage is with: Yacht Club

GPS: 47° 23.811' N 122°19.810' W

Location: East shore of East Passage - "Main Club" dock may be used temporarily while registering or getting keys.

Dockage: 100' w. 50' max. length + 14' width. First come first served.

Restricted Dates:

Boater's Contact: Club Steward (mobile home behind club)

Contact Phone: 206-878-7720

Time Limit: 48 hours - Max 3 boats/YC. Max bean 14', Closed to reciprical Thanksgiving through Jan. 1st.

Rafting: Required

Terms: Green-striped area - South side + West end of "A" dock. Not open to visitors on Mem Day, July 4th, Labor Day.

Facility Comments: Ice machine. Gate & Clubhouse keys avail for \$20 deposit each. Power \$4/day.

Power: 30A

WiFi: Yes

Water on dock: Yes

Restrooms Yes

Showers: Yes

Alternative Mooring Options: None

Alternative Mooring Notes: Des Moines Marina



Fircrest Yacht Club

P.O. Box 1972 Tacoma, WA 98401 USA



Club Information

Co-Commodores

Tom Tinker & Connie Dempsey commodore@fircrestyc.org 253-307-4103 Tom

Club Contact Phone: Email: info@fircrestyc.org WEB page: https://www.fircrestyc.org

Local Area

Laundry: Yes

Restaurants: Anthonys Home Port Restaurant within walking distance. Groceries 1 mile by bus/ Pt. Defiance Zoo, Aquarium, & antique shops w/in walking distance.

Transportation: Tacoma Transit Bus

Local Marine Services

Name: Phone: Pump-Out: Yes Fuel: Yes Haul-Out: VHF Channel: Chandlery: Other Information: Repair available in marina.

Moorage

Moorage is with: Marina GPS: 47° 18.30' N 122° 30.69' W Location: At Breakwater Marina in YC basin at Pt. Defiance. Dockage: 55' max length. **Restricted Dates:** Boater's Contact: Marina / Dockmaster Contact Phone: 253-752-6663 / 253-722-9676 ?? Time Limit: 2 nights / 4 times per month, electricity is extra Rafting: Terms: Reservation recommended. Slip assignments at fuel dock. **Facility Comments:** Power: 30A WiFi: No Water on dock: Yes Restrooms Yes Showers: Yes Alternative Mooring Options: None **Alternative Mooring Notes:**



Fox Island Yacht Club

P.O. Box 1 — 1061 12th Ave Fox Island, WA 98333 USA





Club Information

Commodore

Tony Isaacs tisaacs408@comcast.net

Club Contact

Phone: 253-549-2603 msg

Email: webmaster@fiyc.com

WEB page: https://www.fiyc.com

Club House

Hours: Comments: Covered pavilion, pickle ball court, restrooms and facilities.

Local Area

Laundry: No Restaurants: NO Transportation:

Local Marine Services

Name: Phone: Pump-Out: No Fuel: No Haul-Out: No VHF Channel: Chandlery: No Other Information: Nearest fuel docks are in Tacoma. Moorage

Moorage is with: Yacht Club

GPS: 47° 14.411' N 122° 36.091' W

Location: On Fox Island. From center span of Tacoma Narrows Bridge, steer $232 \hat{A}^\circ$ True to entrance to Cedrona Cove - YC on starboard side.

Dockage: 60' dock - 3 boats max. Reciprocal moorage is provided on the signed, inside west T, portion of the dock and buoys only. Reciprocal moorage is not permitted anywhere else on the dock.

Restricted Dates: Moorage CLOSED Labor Day Weekend for Club Cruise. See Calendar of Events on website for dates.

Boater's Contact: Chuck Dunbar

Contact Phone: 909-520-1752 (cell)

Time Limit: 2 nights

Rafting:

Terms: Register at head of dock. At zero tide, depth is 3' at reciprocal dock & 4' at entrance. Bear to the East side of the channel entering and leaving the cove. Rafting is allowed.

Facility Comments: FIYC members may open clubhouse for restroom facilities. WiFi is password protected. Contact Harbormaster for password and restroom code. Power is \$3/day. Pay at registration booth.

Power: 30A

WiFi: Yes

Water on dock: Yes

Restrooms Yes

Showers: Yes

Alternative Mooring Options: None



Gig Harbor Yacht Club

8209 Stinson Ave. — same Gig Harbor, WA 98332 USA

Region: Puget Sound South WA USA



Club Information

Commodore

Christine Neely chris4804@gmail.com 985-788-4804

Club Contact Phone: 253-851-1807 Email: WEB page: https://www.gigharboryc.com

<u>Club House</u> Hours: Comments: May be rented

Local Area

Laundry: Yes Restaurants: Shops & Restaurants within walking distance. Transportation: Local transit, (shuttle trolley, summer only) taxi

Local Marine Services

Name: Phone: Pump-Out: Yes Fuel: No Haul-Out: No VHF Channel: Chandlery: No Other Information: At nearby city guest dock

Moorage

Moorage is with: Marina GPS: 47° 20.30' N 122° 35.30' W

Location: at the head of Gig Harbor bay just E of Anthony's restaurant.

Dockage: 80' total dock Restricted Dates:

Boater's Contact: Office / Jerry Harbaugh / Gary Stoops

Contact Phone: 253-858-2250 / 253-720-0603 / 253-509-0197

Time Limit: 48 hours

Rafting: Allowed

Terms: Gig Harbor Yacht Club has an 80' guest dock for reciprocal use at the Peninsula Yacht Basin Marina. There is a nominal charge for (30 amp) power. Arrangements for longer stays can be made through the marina owner, Jerald Harbaugh, at his going rate and upon slip availability. Jerald's hours are 0900 to 1700 7days a week. Phone / Fax 253-858-2250. Special arrangements can be made with our Commodore when a club cruise is held in the harbor for longer than two days. Power and water are available on the dock. Shower / heads are behind the office. Shops and restaurants are within walking distance. If one of our club officers or members can be of assistance to you, please feel free to contact us. We hope you enjoy your visit.

Facility Comments: Security gate lock & shower combination on Registration form in metal box on office windowsill.

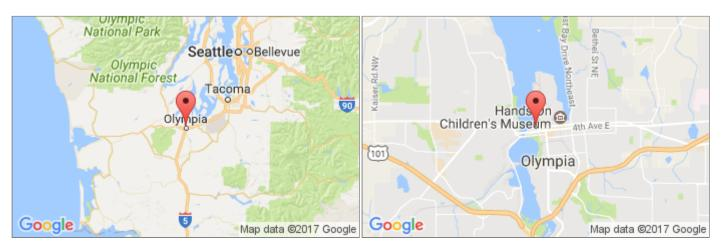
Power: 30A WiFi: Yes Water on dock: Yes Restrooms Yes Showers: Yes Alternative Mooring Options: Anchorage Alternative Mooring Notes:



Olympia Yacht Club

Region: Puget Sound South WA USA

201 North Simmons Street — 201 North Simmons Street Olympia, WA 98501 USA



Club Information

<u>Commodore</u> Walt Schefter commodore@olympiayachtclub.org 360-491-2313

<u>Club Contact</u> Phone: 360-357-6767 Email: commodore@olympiayachtclub.org WEB page: <u>https://www.olympiayachtclub.org</u>

<u>Club House</u> Hours: Comments:

Local Area

Laundry: No

Restaurants: Groceries at head of OYC dock. Hardware, many restaurants, shops, and the State Capitol are within walking distance.

Transportation: Excellent public transit.

Local Marine Services

Name: Port of Olympia Swantown Boatworks

Phone: 360-528-8049

Pump-Out: Yes

Fuel: No

Haul-Out: Yes

VHF Channel:

Chandlery: No

Other Information: Swantown has haulout to 77 tons and several marine repair businesses. Pumpout is across from OYC at Percival Landing. The nearest fuel is at Boston Harbor Marina (www.bostonharbormarina.com).

Moorage

Moorage is with: Yacht Club

GPS: 47° 02.75' N 122° 54.31' W

Location: OYC is at the extreme south end of Budd Inlet. Guest dock is the most southerly OYC dock, directly in front of the Clubhouse.

Dockage: Reciprocal is eastern 160' of the guest dock marked in yellow. Max LOA; 80'; Max. draft: 6'

Restricted Dates:

Boater's Contact: Caretaker Greg Whitaker (Thurs - Mon.)

Contact Phone: 360-357-6767 (caretaker) / 360-280-5757 (cell/emergency)

Reimbursement: N/A

Time Limit: 48 hours complimentary moorage. 5 days/year. No reservations.

Rafting: Not Allowed

Terms: Moorage after 48 hrs: \$.30/ft per day.

Facility Comments: Phone, Ice (\$1/bag), Shower (\$1), Garbage (NE corner of parking lot). Parking limited to one car per boat.

Power: 30A

WiFi: Yes

Water on dock: Yes

Restrooms Yes

Showers: Yes

Alternative Mooring Options: Marina

Alternative Mooring Notes: Public moorage at Port of Olympia Swantown Marina(www.swantownmarina.com) and City of Olympia Percival Landing (http://olympiawa.gov/cityservices/parks/percival-landing.aspx)



Oro Bay Yacht Club

13312 Agate Beach Road Anderson Island, WA 98303 USA



Club Information

Commodore Terry Atkission Club Contact Phone: 253-884-4342 Cmdr Joseph Howells Email: WEB page: https://http://orobayyc.us

Local Area

Laundry: No Restaurants: No Transportation: No

Local Marine Services

Name: Phone: Pump-Out: Yes Fuel: No Haul-Out: No VHF Channel: Chandlery: No Other Information: Small fee for pump-out.

Moorage

Moorage is with: Marina

GPS: 47° 08.165' N 122° 42.124' W

Location: Oro Bay on Anderson Island. Nisqually between McNeil Isl. & river delta. Enter between Cole & Lyle Pts. Follow buoys to Inner Bay. Channel quite shallow at low tides.

Dockage: 55 ft. w. shed at west end. Vessels up to 12' beam. Tie up parallel to N side of dock.

Restricted Dates:

Boater's Contact: Joe Howlles - Commodore

Contact Phone: 253-884-4342

Time Limit: 48 hours / month

Rafting: Not Allowed

Terms: Register at dock box.

Facility Comments: 'His & Hers' Portapotties. Phone w. local directory. Fresh water made by reverse osmosis -- do not wash boats with it. Great views of Mt. Ranier.

Power: 30A

WiFi: No

Water on dock: Yes

Restrooms Yes

Showers: No

Alternative Mooring Options: Anchorage

Alternative Mooring Notes: Anchorage not good when strong SW winds



Quartermaster Yacht Club

P.O. Box 2927 — 23428 Vashon Hwy SW Vashon, WA 98070 USA

Region: Puget Sound South WA USA



Club Information

Commodore

Jeff Chale (Dolly) commodore@qyc1.org 206-910-4864

Club Contact

Phone: 206-463-3309

Email:

WEB page: https://www.qycv.org

Club House

Hours:

Comments: Clubhouse deck & heads available for use. Clubhouse access subject to QYC approval - contact Rear Commodore

Local Area

Laundry: No

Restaurants: Burton Coffee Stand, B&B & Burton Store Near.

Transportation: Limited bus service to Vashon 5 miles north.

Local Marine Services

Name: Phone: Pump-Out: No Fuel: No Haul-Out: No VHF Channel: None monitored Chandlery: No Other Information: Nearest Fuel @ Breakwater Marina in Tacoma - 9 miles.

Moorage

Moorage is with: Yacht Club

GPS: 47° 23.62' N 122° 27.84' W

Location: Vashon Island - SW Inner Quartermaster Harbor.

Dockage: 60' (depending on tide). First come, first serve.

Restricted Dates: Our yearly Jr. Sailing Program is between 8:45 AM and 5:00 PM, Mon thru Thurs, usually starts 7/5 for six weeks.

Boater's Contact: Glenn McCormick, Caretaker

Contact Phone: 206-498-8348

Time Limit: Free first 48 hours & max 4 days/month. Extra days \$0.25/ft. Electricity (30 amp) is available at \$4.00 per day. On First Come, First Served basis. Plan to arrive between sunrise & sunset. Check out at noon. Noise limit after 10 pm.

Rafting: Allowed

Terms: Reciprocal moorage is located on the inside of the two main floats toward the shore. Exercise caution at low tide, and extreme caution if the wind is up. Register at gray box at foot of ramp. Drop completed form with fees in lower gray locked box.

Facility Comments: Gate combo & key to heads in registration box. No garbage service. Respect Private property & beach north of club. Use beach to the south for your pleasure and walking your pets.

Power: 30A

WiFi: No

Water on dock: Yes

Restrooms Yes

Showers: No

Alternative Mooring Options: Anchorage

Alternative Mooring Notes: Caretaker Glenn McCormick on "Sara" in S-48. 206-498-8348

Shelton Yacht Club

Region: Puget Sound South WA USA

Mailing: P.O. Box 2270 or — Physical location: 701 E Pine St. Shelton, WA 98584 USA



Club Information

Commodore

Linda Shrum Linda_Shrum@SheltonYachtClub.com 360-490-5570

Club Contact

Phone: 360-426-9476 Email: SYC@SheltonYachtClub.com WEB page: <u>https://www.SheltonYachtClub.com</u>

Club House

Hours: As needed Comments: Call in advance if want to use the clubhouse. Call Per Nilsen at 360-229-6718 to reserve.

Local Area

Laundry: No

Restaurants: Downtown Shelton is approx 6 blocks away.

Transportation: Free bus from our parking lot during Oysterfest.

Local Marine Services

Name: Shelton Yacht Club Phone: Pump-Out: Yes Fuel: No Haul-Out: No VHF Channel: None Chandlery: No Other Information: Haul Out is restricted to Yacht Club Members only....

Moorage

Moorage is with: Marina

GPS: 47° 12.835' N 123° 5.096' W

Location: Hammersley Inlet is 8 mi with currents up to 5 kn. With proper planning, a depth sounder, & care, it can be navigated without incident. Mariners are advised to create a route, and stick to it.

Dockage: GUEST DOCK IS 113 FEET LONG AND IS TWO SIDED ALLOWING FOR 180 FEET OF MOORAGE. HOLDING TANK PUMP OUT TAKES UP 40 FEET.

Restricted Dates:

Boater's Contact: Wendy Smith

Contact Phone: (360) 426-1151

Time Limit: 48 hours - Limited to one visit every 30 days

Rafting: Required

Terms: Self-registration at head of dock. There is a \$5.00 charge per night paid to The Port of Shelton. Three Power Pedestals are equipped with six 30 amp outlets. Electricity is free.

Facility Comments: We have a large area on the pier for visiting yacht club functions. Visit us and enjoy the Mason County Oysterfest on the first weekend of October every year!

Power: 30A

WiFi: Yes

Water on dock: Yes

Restrooms Yes

Showers: No

Alternative Mooring Options: Anchorage

Alternative Mooring Notes: Secure anchorage is available in Oakland Bay near the outside of the marina



South Sound Sailing Society

P.O. Box 1102 Olympia, WA 98507-1102 USA Region: Puget Sound South WA USA



Club Information

Commodore

Mary Campbell commodore@ssssclub.com

commodore@ssssc

Club Contact

Phone:

Email: http://www.ssssclub.com/

WEB page: https://ssssclub.com

Local Area

Laundry: No

Restaurants: Yes, Downtown Olympia within easy walking distance. Farmers Market north of landing.

Transportation: Intercity Transit (bus station two blocks away)

Local Marine Services

Name: Swantown Boatworks Phone: 360-528-8059 Pump-Out: Yes Fuel: No Haul-Out: Yes VHF Channel: Chandlery: Yes

Other Information: Fuel available at Boston Harbor Marina.

Moorage

Moorage is with: Marina

GPS: 47° 02.779' N 122° 54.286' W

Location: Head of Budd Inlet South of Port of Olympia Marine Terminal below boardwalk at Percival Landing. D-Dock is at West side of waterway below Oyster House. E-Dock is at East side of waterway across from D-Dock and below park. F-Dock is at East side of waterway before D- and E-Docks. Location of pump out station.

Dockage: On space available basis. First come first served.

Restricted Dates: E-Dock water shut off November 1st.

Boater's Contact: City of Olympia Parks, Arts and Recreation

Contact Phone: 360-753-8380

Reimbursement: Mail Original receipt, Registration form and a Copy of your current YC membership card to: South Sound Sailing Society attn Reciprocal Manager PO Box 1102 Olympia, WA 98507

Time Limit: First-Come-First-Served. No charge for 4 hrs or less. Max stay 7 days. First 48 hrs reimbursed. Additional days: E-Dock: \$16/day up to 20' plus \$0.80/ft-day over 20' D-Dock: \$11/day up to 20' plus \$0.40/ft-day over 20'

Rafting: Allowed

Terms: Register at Olympia Center, 222 Columbia NE, the large building to the east of 'E' dock (Mon-Sat)

Facility Comments:

Power: None,30A

WiFi: No

Water on dock: Yes

Restrooms Yes

Showers: Yes

Alternative Mooring Options: None

Alternative Mooring Notes: Port Plaza @ \$10/day up to 20' plus \$0.40/ft-day over 20'



Tacoma Yacht Club

5401 Yacht Club Drive Tacoma, WA 98407 USA Region: Puget Sound South WA USA



Club Information

Commodore

Mark Helling mehelling@hotmail.com 253-905-5554

Club Contact

Phone: 253-752-3555

Email: info@tacomayachtclub.org

WEB page: https://www.tacomayachtclub.org

Club House

Hours: Office Open: Monday - Friday 9:30am - 5:30pm Restaurant Hours: Wed-Thurs 11am - 2pm & 5pm - 9pm Fri-Sat 11am - 2pm & 4pm - 9pm Sun 10am - 8pm.

Comments: Dining in clubhouse specialized in steak & seafood. Also salad bar & Sunday brunch (last Sunday of the month). Reservations recommended (253-752-3555). Credit Cards only.

Local Area

Laundry: No

Restaurants: Yes. Enjoy the best views of Commencement Bay and Olympic Mountain range from clubhouse dining or deck.

Transportation:

Local Marine Services

Name: Point Defiance Marina Public Dock

Phone: (253) 591-5325

Pump-Out: Yes

Fuel: No

Haul-Out: No

VHF Channel:

Chandlery: No

Other Information: The Point Defiance Marina is a site located within Point Defiance Park along Commencement Bay in Tacoma, WA, in the southern portion of the greater Seattle-Tacoma metro area.

Moorage

Moorage is with: Yacht Club

GPS: 47° 18.352' N 122° 30.732' W

Location: Tacoma Point Defiance - Slag Pile. Just beyond the breakwater to your left as you enter the marina. Reciprocal dock is "V" shaped and clearly marked.

Dockage: 100' total dock. Max 4 boats.

Restricted Dates: Friday October 28 - Friday November 4, 2016 the guest/member docks will be CLOSED due to pile driving work.

Boater's Contact: Guard House

Contact Phone: 253-761-9399 or 253-752-3555

Time Limit: 48 hour courtesy stay. Boats overstaying limit - \$1/foot/day, minimum \$20

Rafting: Not Allowed

Terms: Guest Moorage is just beyond breakwater to your left as you enter the marina. Complete registration envelope at Clubhouse. \$2/night power fee. Showers are located in the basement of the clubhouse and are always open. Laundry Mat located approximately 1/2 mile away.

Facility Comments: Showers are located in the basement of the clubhouse and are always open. Laundromat located approximately 1/2 mile away.

Power: 30A

WiFi: Yes

Water on dock: Yes

Restrooms Yes

Showers: Yes

Alternative Mooring Options: Marina

Alternative Mooring Notes: Point Defiance Marina Public Dock located on the right before you reach breakwater wall.



Three Tree Point Yacht Club

P.O. Box 98700 Des Moines, WA 98198 USA Region: Puget Sound South WA USA



Club Information

<u>Commodore</u> Dave Clifford jodaclifford@gmail.com 206-910-2859

Club Contact Phone: 206 713-4271 Carol Jones Email: WEB page: <u>https://www.ttpyc.org</u>

Local Area

Laundry: No Restaurants: Shore-side restaurants & shops within walking distance.

Transportation: Metro Bus and Taxi Services

Local Marine Services

Name: CSR Des Moines

Phone: 206 878-4414

Pump-Out: Yes

Fuel: Yes

Haul-Out: Yes

VHF Channel:

Chandlery: Yes

Other Information: CSR privately-operated boat repair yard can handle virtually all of your maintenance and repair needs.

Moorage

Moorage is with: Marina GPS: 47° 24.092' N 122° 19.893' W

Location: Radio and phone calls and other communications should be to the Des Moines Marina.

Dockage: Max. 2 slips/night. FCFS.

Restricted Dates:

Boater's Contact: Marina manager

Contact Phone: 206-824-5700

Time Limit: 1 nights, 1 time/30 days, up to 3 nights a year. First two request per night. Free moorage only - Pay other fees & utility charges.

Rafting: Allowed

Terms: P&GR - mail to TTPYC Attn: Treasurer

Facility Comments: Cable Television available.

Power: 30A

WiFi:

Water on dock: Yes

Restrooms Yes

Showers: Yes

Alternative Mooring Options: None, Marina



Viking Yacht Club

PO Box 12053 Tacoma, WA 98412-0094 USA

Region: Puget Sound South WA USA



Club Information

Commodore

Wayne Davidson waynerd5@live.com 425-413-1992

Club Contact

Phone: (253 468 0824) Helge Johansen Wedmaster Email: johansenh@net-venture.com WEB page: <u>https://www.thevikingyachtclub.com</u>

Local Area

Laundry: Yes Restaurants: Restaurant near. Basic store nearby. Transportation: Taxi service

Local Marine Services

Name: Modutech Marine, Hylebos Marina Phone: Pump-Out: Yes Fuel: No Haul-Out: No VHF Channel: 79 or 16

Chandlery: No

Other Information: Marine repair / haul-out available. Boat yards nearby on the waterway. NE Tacoma on Marine View Drive

Moorage

Moorage is with: Marina GPS: 47° 16.846' N 122° 23.582' W

Location: Just inside the entrance of the Tacoma Hylebos Waterway - about 2 miles SE of Brown's Point.

Dockage: Docks & Slips. Call ahead.

Restricted Dates:

Boater's Contact: William Dillon - Manager

Contact Phone: 253-627-7676

Time Limit: 1 days

Rafting: Not Allowed

Terms: Large guest dock has no power, Moorage slips have full services (call ahead). Pay at marina & fill out reimbursement form.

Facility Comments: Small store at marina with ice and others misc. items.

Power: 30A,50A

WiFi: No

Water on dock: Yes

Restrooms Yes

Showers: Yes

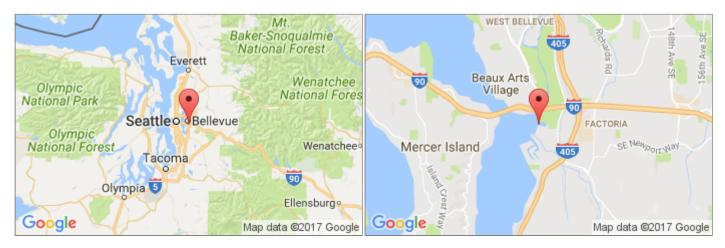
Alternative Mooring Options: None



Bellevue Yacht Club

P.O. Box 1175 Bellevue, WA 98009 USA





Club Information

Commodore Sandy Dupleich commodore@bellevueyachtclub.com Club Contact Phone: Kurt Herman, 425-941-6320 Email: rearcommodore@bellevueyachtclub.com WEB page: https://www.bellevueyachtclub.com

Local Area

Laundry: No Restaurants: Yes. Shopping mall several miles away with restaurants & entertainment.

Transportation:

Local Marine Services

Name: Phone: Pump-Out: No Fuel: Yes Haul-Out: Yes VHF Channel: none monitored Chandlery: No Other Information:

Moorage

Moorage is with: Marina GPS: 47° 34.550' N 122° 11.296' W Location: Lake Wash. Park Shore - South of I-90 Channel Bridge on East side. Dockage: 45' total length **Restricted Dates:** Boater's Contact: Tom Lisk Contact Phone: 425-746-7225 Time Limit: 48 hours Rafting: Not Allowed Terms: Office 8 am - 8 pm 7 days/wk after Memorial Day. Call ahead if arriving after 8 pm. Facility Comments: A Seattle Boat service center is located at Newport Yacht Basin. Power: 30A WiFi: No Water on dock: Yes Restrooms Yes Showers: No Alternative Mooring Options: None



Duwamish Yacht Club

1801 South 93rd Street Seattle, WA 98108 USA Region: Seattle Area WA USA



Club Information

Commodore

Brian Shanafelt

Club Contact

Phone: 206-767-9330

Email: duwamishyachtclub@Q.com

WEB page: https://www.duwamishyachtclub.com

Club House

Hours: (Tues/Thurs 10 - 3) **Comments:** Activity area with restrooms, free showers and coinoperated laundry.

Local Area

Laundry: Yes

Restaurants: Several restaurants and a Grocery store are within walking distance.

Transportation: Bus stop 1/2 mile walk. About 30-45 min ride to Safeco Field, Space Needle, or Pike Place Market. Taxi fare approx \$30 to SeaTac Airport and \$10 to Museum of Flight (or ~2 mile flat bicycle ride/walk)

Local Marine Services

Name: Delta Marine

Phone: (206) 763-2383

Pump-Out: Yes

Fuel: No

Haul-Out: Yes

VHF Channel:

Chandlery: No

Other Information: Pump-out (no charge if using the reciprocal) on "B" dock, adjacent to reciprocal slip.

Moorage

Moorage is with: Yacht Club

GPS: 47dg 31.192' N 122dg 18.447' W

Location: On Duwamish River - Approx. 45 min cruise time up river from Elliott Bay 1/2 mile past the 14th Ave. bridge. Listen to VHF 14 for bridge closures. Approach w. incoming tide. Beware fishing nets Sept. thru Dec.

Dockage: 45'

Restricted Dates:

Boater's Contact: Kathryn M

Contact Phone: (206) 767-9330

Time Limit: 3 nights in 30 day period

Rafting: Not Allowed

Terms: One 45' side-tie at End of "B" dock, adjacent to pumpout. If desired, water and 30 amp power are available at the dock for \$3.00 per night. Registration kiosk with utilities payment envelopes and gate/clubhouse key is at the foot of the ramp on "B" dock.

Facility Comments: Register at Kiosk + get dock/main gate/clubhouse key.

Power: 30A

WiFi: No

Water on dock: Yes

Restrooms Yes

Showers: Yes

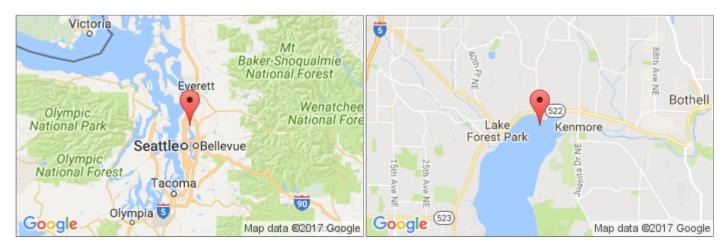
Alternative Mooring Options: None



Hidden Harbor Yacht Club

Region: Seattle Area WA USA

319 Nickerson Street #194 Seattle, WA 98109 USA



Club Information

<u>Commodore</u> Dane Fantz d_fantz@yahoo.com 425.413.5945

<u>Club Contact</u> Phone: 206-218-5476 Email: jpaulquinn@gmail.com WEB page: <u>https://www.hhycseattle.com</u>

Local Area

Laundry: Yes Restaurants: Transportation:

Local Marine Services

Name: Phone: Pump-Out: Yes Fuel: Yes Haul-Out: No VHF Channel:

Chandlery: Yes

Other Information: There is a gas fuel dock just to the east (Northlake Marina). Easy walk to groceries, drug store, restaurants, and banks. Take a sight seeing flight on Kenmore Air or a dingy ride up the Sammamish river.

Moorage

Moorage is with: Marina GPS: 47° 45.30'N 122° 15.776'W

Location: Lake Washington Latitude 47-45.30 and longitude 122-15.775

Dockage: 2 boats any of any size

Restricted Dates:

Boater's Contact: Larry Parrett - Rear Commodore

Contact Phone: 206.661.2353

Time Limit: 48 hours of free moorage per 30 day period (max 10 days per year per boat)- two boats moor on the pier just west of the pump out

Rafting: Allowed

Terms: Check in with the harbor master

Facility Comments: Sparse, but great location for visiting north end of lake Washington

Power: 30A,50A

WiFi: No

Water on dock: No

Restrooms Yes

Showers: No

Alternative Mooring Options: None

Alternative Mooring Notes: Overnight anchoring in Lake Union and Lake Washington prohibited with the exception of Andrew's Bay next to Seward Park.



Meydenbauer Bay Yacht Club

P.O. Box 863 Bellevue, WA 98009 USA Region: Seattle Area WA USA

Clyde Hill (520) Mt. ake Baker-Snoqualmie National Forest Medina Washing Everett Wenatchee Olympic Bellevue Collect National Fores National Park Bellevue Seattleo Bellevue Olympic National Forest Tacoma WEST BELLEVUE 90 405 Olympia 5 Ellensburg Beaux Arts Google Google 90 Map data ©2017 Google Map data ©2017 Google Village

Club Information

Commodore

Bill Herman

bill@summerhours.com 425-444-6194

Club Contact

Phone: Office 425-454-8880

Email: manager@mbycwa.org

WEB page: https://www.mbycwa.org

Club House

Hours: Office closed Mon & Tues. Clubhouse private. **Comments:** Clubhouse private, no restaurant, reciprocal moorage only.

Local Area

Laundry: No

Restaurants: Restaurants, Bar & upscale shopping near in Bellevue.

Transportation: Taxi, easy Old Shanks Mare

Local Marine Services

Name: Seattle Lake Union area Phone: Pump-Out: Yes Fuel: No Haul-Out: No VHF Channel: none monitored Chandlery: No Other Information:

Moorage

Moorage is with: Yacht Club

GPS: 47° 36.491' N 122° 12.545' W

Location: Outer end of Dock 2 (middle dock at far East end of Meydenbauer Bay)

Dockage: 60' with 9ft dockside depth.

Restricted Dates: As currently posted, under review for coming season, to be announced each April.

Boater's Contact: Jesus Valdez-Club Mgr.

Contact Phone: 425-454-8880 (Tues - Sat. 0830 - 1700 hrs)

Time Limit: 2 days/calendar month - First come first served. **Rafting:** Allowed

Terms: Call MBYC office prior to arrival. Registration packet avail at head of dock 2 when office closed.

Facility Comments: Restrooms at head of Dock 3. Garbage & recycling. BBQs/grills prohibited - use Club BBQ on terrace below office. No fishing or swimming from club docks. Electricity \$3/day.

Power: 30A

WiFi: Yes

Water on dock: Yes

Restrooms Yes

Showers: No

Alternative Mooring Options: Anchorage



Puget Sound Yacht Club

Region: Seattle Area WA USA

2321 North Northlake Way — 2321 North Northlake Way Seattle, WA 98103 USA



Club Information

Commodore

Bob Josephson

rajosephson@gmail.com Club Contact

Phone: Call Dockmaster 206 595 6351

Email:

WEB page: https://www.pugetsoundyc.org

<u>Club House</u> Hours: Call in advance Comments: Reciprocal visitors welcome to use 2nd floor deck

Local Area

Laundry: Yes

Restaurants: Yes. A map for the surrounding area listing facilities and key points of interest is posted in the kiosk.

Transportation: Cab or Burke Gillman bike trail. Also there are a number of Restaurants at the south end of Lake Union you can dinghy to.

Local Marine Services

Name: Dunato's Boat Yard next door

Phone: 206 547 7852

Pump-Out: Yes

Fuel: Yes

Haul-Out: Yes

VHF Channel:

Chandlery: Yes

Other Information: Fuel and pump out is available about 1 mile to the west by Fremont Bridge, Morrison's North Star Marina 206 284 6600 Fisheries Supply is a 5 minute walk to west via bike trail.

Moorage

Moorage is with: Yacht Club

GPS: 47° 38.94' N 122° 19.81' W

Location: Lake Union - East of Gasworks Park

Dockage: Up to 55' with some overhang Also Dockmaster will move a member's boat or allow moorage to a members boat.

Restricted Dates: Opening Day Fourth of July

Boater's Contact: Dockmaster: Pat Hansen on Midnight Sun

Contact Phone: 206 595 6351

Time Limit: 2 days. 4 days/4 month period. Max 2 boats/YC. 12 days/calendar year. Extra days at \$0.50/ft/day.

Rafting: Allowed

Terms: East side of dock with red cap rail. Register @ kiosk next to flagpole. Power \$3 per day. Secondary reciprocal moorage may be assigned by the dockmaster in a vacant member slip.

Facility Comments: Power is \$3 per day. Gate combination and gate card in registration envelopes. Access to some facilities through Dockmaster. Ice machine behind kiosk.

Power: 30A

WiFi: No

Water on dock: Yes

Restrooms Yes

Showers: Yes

Alternative Mooring Options: None

Alternative Mooring Notes: Contact dockmaster to raft or move a boat



Queen City Yacht Club

Region: Seattle Area WA USA

2608 Boyer Avenue East Seattle, WA 98102 USA



Club Information

<u>Commodore</u> Dave Bedner commodore@queencity.org

206-709-2000

<u>Club Contact</u> Phone: 206-709-2000

Email: queencity@queencity.org

WEB page: https://www.queencity.org

Club House

Hours: Office 1000 - 1600 weekdays. Clubhouse frequently open in evening for events.

Comments: Friday lunches & Saturday & Sunday breakfasts served.

Local Area

Laundry: Yes

Restaurants: Small grocery & deli 3 blocks W of club. Many restaurants w/in 1 - 2 miles of the club.

Transportation: Bus to downtown Seattle stops at club's front door.

Local Marine Services

Name:

Phone:

Pump-Out: Yes

Fuel: No

Haul-Out: No

VHF Channel:

Chandlery: No

Other Information: Fuel & repair facilities located in Lake Union. Pumpout between docks 1 and 2.

Moorage

Moorage is with: Yacht Club

GPS: 47° 38.60' N 122° 18.90' W

Location: SW Portage Bay (between Lake Union & Lake Washington). Adjacent to SR 520 freeway viaduct.

Dockage: 100ft.

Restricted Dates:

Boater's Contact: Clubhouse Manager

Contact Phone: 206-709-2000

Time Limit: 5 days/month

Rafting: Allowed

Terms: South side of Dock 3 (in 4 - 6 ft of water). Register at Kiosk under first covered moorage area. At the kiosk you will find a letter of welcome that will include the access codes for the Dock3 gate and clubhouse.

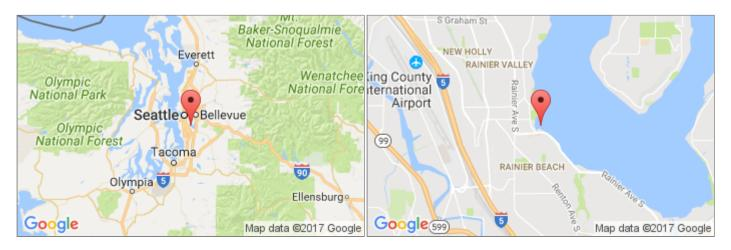
Facility Comments: Heads & showers open 800 to 1800. Minimum utility fee \$4 / night. Laundry left of clubhouse main doors. See office for WiFi password.

Power: 30A WiFi: Yes Water on dock: Yes Restrooms Yes Showers: Yes Alternative Mooring Options: None Alternative Mooring Notes:



Rainier Yacht Club

9094 Seward Park Avenue South Seattle, WA 98118 USA Region: Seattle Area WA USA



Club Information

Commodore

Greg Wharton Commodore@Rainieryachtclub.org 206 722-9576

<u>Club Contact</u> Phone: 206-722-9576 Email: Recip@rainieryachtclub.com WEB page: <u>https://www.rainieryachtclub.com</u>

Club House Hours: Comments:

Local Area

Laundry: Yes Restaurants: Dining & shopping (Safeway etc.) within walking distance.

Transportation: On major bus route & taxis.

Local Marine Services

Name: Phone: Pump-Out: Yes Fuel: No Haul-Out: No VHF Channel: none monitored Chandlery: No Other Information:

Moorage

Moorage is with: Marina GPS: 47° 31.304' N 122° 15.670' W

Location: Slips at end of "E" dock in Parkshore Marina.

Dockage: Room for 2 boats - (1) 30' (1) 40'

Restricted Dates:

Boater's Contact: Doug - Marina Manager

Contact Phone: 206-725-3330

Time Limit: Up to 1 week (unless other boaters are waiting for reciprocal moorage).

Rafting: Allowed

Terms: Side Tie - Sign in at box at club house. 30A power no charge first 48 hrs. \$3/day after that.

Facility Comments: Lock box combo on lower rear door of clubhouse = 777. Key inside fits gate, laundry, showers, & restrooms at Parkshore Marina.

Power: 30A

WiFi: Yes

Water on dock: Yes

Restrooms Yes

Showers: Yes

Alternative Mooring Options: Anchorage, Marina

Alternative Mooring Notes: Andrews Bay anchorage is just a bit north (near Seward Park).



Seattle Singles Yacht Club

Region: Seattle Area WA USA

2442 NW Market Street #432 — 2040 Westlake Ave N Seattle, WA 98109 USA



Club Information

Commodore Kami Farrell commodore@SeattleSinglesYC.com 949-394-4840

Club Contact Phone: Email: info@SeattleSinglesYC.com WEB page: <u>https://www.SeattleSinglesYC.com</u>

Local Area

Laundry: Yes Restaurants: Yes Transportation: Bus or Taxi

Local Marine Services


Name: Phone: Pump-Out: Yes Fuel: Yes Haul-Out: Yes VHF Channel: 17 Chandlery: Yes

Other Information: Chandlery and ship store close by Ballard is within walking distance

Moorage

Moorage is with: Marina GPS: 47° 39.515 N 122° 22.690 W Location: Fisherman's Terminal, Lake Washington Ship Canal. Seattle Dockage: Large yachts, but only 40' is reimbursed **Restricted Dates:** Boater's Contact: Harbormaster, 24 hours phone / Main office Contact Phone: 206-787-3395 Reimbursement: See http://seattlesinglesyc.com/reciprocals/ Time Limit: See http://seattlesinglesyc.com/reciprocals/ Rafting: Not Allowed Terms: see Fisherman's Terminal Harbormaster **Facility Comments:** Power: 30A WiFi: No Water on dock: Yes Restrooms Yes Showers: Yes Alternative Mooring Options: Marina

Alternative Mooring Notes: Shilshole Bay Marina is nearby, just outside the locks.



Seattle Yacht Club

Region: Seattle Area WA USA

1807 East Hamlin Street Seattle, WA 98112 USA



Club Information

Commodore Chris Warner Club Contact Phone: 206-325-1000 Email: reciprocity@seattleyachtclub.org

WEB page: https://www.seattleyachtclub.org

Club House

Hours: Mon 8:30 a.m.- 3 p.m.; Tues - Sat 8:30 a.m.- 10 p.m.; Sun 10 a.m. - 10 p.m. Closed some holidays & special events. **Comments:** Dining & Bar facilities. Fine dining - Ward Room. Casual dining - Marine Room & deck. No cell phones in clubhouse. Marine Room open Mon (lunch only), Tues - Sun (lunch & dinner). Ward Room closed Mon.

Local Area

Laundry: No

Restaurants: Yes. Grocery store within walking distance. **Transportation:** Bus avail within walking distance.

Local Marine Services

Name: Phone: Pump-Out: No Fuel: Yes Haul-Out: No VHF Channel: Chandlery: No Other Information: Fuel 1 mile away.

Moorage

Moorage is with: Yacht Club

GPS: 47° 38.707 N 122° 18.716' W

Location: Through locks from Puget Sound to freshwater. Follow canal to SE side of Portage Bay - 1/2 mile SW of Montlake Bridge - just North of I-520 floating bridge.

Dockage: 220' total. First come first served plus member slips which can be reserved.

Restricted Dates:

Boater's Contact: Tanya Treat

Contact Phone: 206-325-1000

Time Limit: 2 days/year free + 14 days/year at posted moorage rates also member slips with reservations at posted moorage rates.

Rafting: Allowed

Terms: SE finger of pier 2 (the only uncovered dock). West end for boats 30'+ / Near gate on South side for boats under 30'. Rafting up to 3 deep. Use of member slips through office only -- can reserve in advance. 30A & 50A power - \$3/day.

Facility Comments: Check in at front desk 2nd floor clubhouse. Showers in clubhouse. Ice, phones, garbage. WiFi on docks and in clubhouse.

Power: 30A

WiFi: Yes

Water on dock: Yes

Restrooms Yes

Showers: Yes

Alternative Mooring Options: None

Alternative Mooring Notes: Use of member slips includes reservations no courtesy days posted moorage rates.



Shilshole Bay Yacht Club

2442 NW Market Street - Box 98 Seattle, WA 98107 USA Region: Seattle Area WA USA



Club Information

Commodore

Colin Shannon-Garvey commodore@shilshole-bayyc.org

Club Contact

Phone:

Email: commodore@shilshole-bayyc.org WEB page: https://www.shilshole-bayyc.org

Local Area

Laundry: Yes Restaurants: Several restaurants near. Transportation: Seattle Metro Transit

Local Marine Services

Name: Phone: Pump-Out: Yes Fuel: Yes Haul-Out: Yes VHF Channel: 17 Chandlery: Yes Other Information: Full Service Marina - West Marine store nearby.

Moorage

Moorage is with: Marina

GPS: 47° 41.05' N 122° 24.27' W

Location: Go to H dock (guest & fuel) if you can't reach harbormaster.

Dockage:

Restricted Dates:

Boater's Contact: After hours & guest moorage / main office / outside Seattle

Contact Phone: 206-601-4089 (for guest moorage) / 206-787-3006 / 800-426-7817 ext 3006

Time Limit: 1 night/boat/calendar year. Electricity is not included.

Rafting:

Terms: Pay moorage fees to marina and request a "SBYC reimbursement form". You can also download reimbursement form from web site. Mail completed form to SBYC for reimbursement.

Facility Comments: Limited groceries at fuel dock.

Power: 30A

WiFi: Yes

Water on dock: Yes

Restrooms Yes

Showers: Yes

Alternative Mooring Options: None



Tyee Yacht Club - Seattle

Region: Seattle Area WA USA

P.O. Box 17036 — 3229 Fairview Ave. East Seattle, WA 98107-0736 USA



Club Information

Commodore Peter Ricks 253-377-0649

Club Contact Phone: 253-377-0649

Filone. 255-577-0049

Email: info@tyeeyachtclub.org

WEB page: https://www.tyeeyachtclub.org

<u>Club House</u> Hours: not open Comments: Private. TYC founded in 1946.

Local Area

Laundry: No

Restaurants: Several excellent restaurants within 2 blocks. U-district shopping area, Queen City, and Seattle Yacht Club are within a mile or so.

Transportation:

Local Marine Services

Name: Phone: Pump-Out: Yes Fuel: Yes Haul-Out: Yes VHF Channel: Chandlery: Yes Other Information: Fuel near. Pump out at Morrison's Fuel Dock

Moorage

Moorage is with: Yacht Club

GPS: 47° 39.04' N 122° 19.40' W

Location: NE end of Lake Union just before the freeway bridge. Clubhouse & dock are clearly visible from the water. Approx. 35 min. from Gov't Locks at the 7 knot speed limit.

Dockage: (1) 30' slip & (1) 40' slip

Restricted Dates:

Boater's Contact: Peter Ricks

Contact Phone: 253-377-0649

Time Limit: 3 days - call to extend. Power \$5

Rafting: Allowed

Terms: Charge \$5 per night The floating dinghy dock in front of clubhouse is for members only.

Facility Comments: Padlock combination is the year that TYC was founded. Gates to the streets are locked at all times. Water on dock is turned off during freezing wheather.

Power: 30A

WiFi: No

Water on dock: Yes

Restrooms No

Showers: No

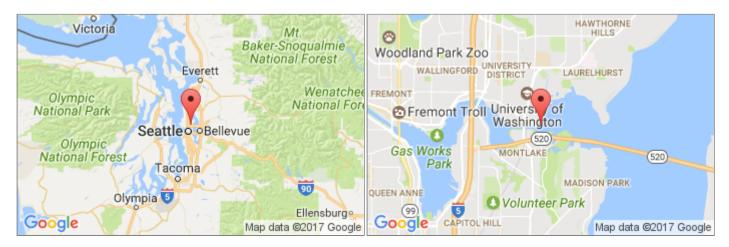
Alternative Mooring Options: None



Washington Yacht Club

Region: Seattle Area WA USA

Box #352238 SAO 235 — HUB 259 Seattle, WA 98195 USA



Club Information

<u>Commodore</u> Daniel Anderson <u>Club Contact</u> Phone: YC Office 425-298-5670 Email: commodore@washingtonyachtclub.org WEB page: <u>https://http://uwsail.org</u>

Local Area

Laundry: No

Restaurants: Many ethnic restaurants & shopping mall within walking distance.

Transportation: Frequent Seattle Metro bus service available across the Montlake Bridge to the south.

Local Marine Services

Name:

Phone:

Pump-Out: No

Fuel: No

Haul-Out: No

VHF Channel:

Chandlery: No

Other Information: Washington Yacht Club office 425-298-5670 Waterfront Activities Center near 206-543-9448

Moorage

Moorage is with: Yacht Club

GPS: 47° 38.88' N 122° 17.93' W

Location: NW of green can buoy 27 in Lake Wa. Ship Canal -East of Montlake Bridge - adjacent to Husky football stadium on 200' outer dock (not connected to land). Dinghy needed to cross 25' water to shore.

Dockage: 200' total on outer dock.

Restricted Dates: Not available during Husky games or Opening Day

Boater's Contact: Jim Seagren or Lori Stamper

Contact Phone: (206) 291-4936

Time Limit: 3 consecutive days

Rafting: Not Allowed

Terms: FCFS. No reservations. No formal sign-in necessary.

Facility Comments: Restrooms available during daylight hours. Trash collection available. Canoe & rowboat rental near.

Power: None

WiFi: No

Water on dock: Yes

Restrooms Yes

Showers: Yes

Alternative Mooring Options: None

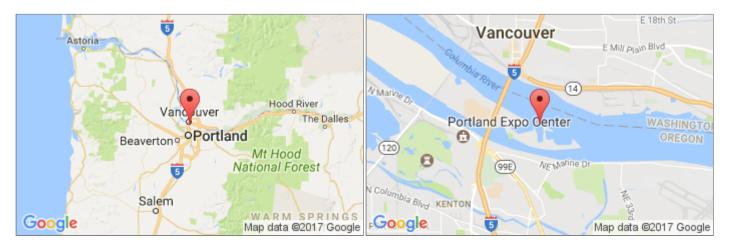
Alternative Mooring Notes: No Dock or Moorage during football games



Columbia River Yacht Club

37 NE Tomahawk Island Drive Portland, OR 97217-7933 USA





Club Information

Commodore

Chris Taylor

503-781-7150

Club Contact

Phone: 800-646-2792 or 503-289-6561 Clubhouse Manager

Email: myhipnautic@yahoo.com

WEB page: https://www.cryc.com

Club House

Hours: 8:00 AM to 4:30 PM plus Saturday lunch. Open for special events. Available for rentals for weddings and celebrations.

Comments: Richard Ransome, General Manager: 503-289-6561

Local Area

Laundry: No

Restaurants: Near, walking distance: Island Cafe (seasonal, Hidden Bay Cafe, Safeway, Target (1 mile)

Transportation: Bus, Taxi and Max line near by: 1 mile

Local Marine Services

Name: Phone: Pump-Out: Yes Fuel: Yes Haul-Out: No VHF Channel: 12 Chandlery: Yes

Other Information:

Moorage

Moorage is with: Yacht Club GPS: 45° 36.59' N 122° 39.81' W

Location:

Dockage: 700' total guest dock.

Restricted Dates:

Boater's Contact: Richard Ransome - General Manager

Contact Phone: 503-289-6561 or 800-646-2792

Time Limit: 1 day free - Additional days at \$0.25/ft/day.

Rafting: Allowed

Terms: Guest Dock "A" Dock. Sign in at YC office. \$1m Ins Coverage required. CRYC must be listed as "additional insured" on the insurance certificate.CRYC address is 37 NE Tomahawk Island Dr Portland OR 97217. Fly Club Burgee and sign in at CRYC office. Guest Dock has 30 amp (\$3.00 per day) or 50 Amp (\$5.00 per day) service.

Facility Comments: Gated access. Blazers & white trousers. call office for WiFi access Restrooms in Club House. No showers but there are showers near by.

Power: None WiFi: Yes Water on dock: Yes Restrooms No Showers: No Alternative Mooring Options: None Alternative Mooring Notes:



Hayden Island Yacht Club

12050 North Jantzen Drive Portland, OR 97217 USA Region: Portland Area OR USA



Club Information

Commodore Don Read Club Contact Phone: 503-816-8000 Cmdr Don Read (2011) Email: reads61@comcast.net WEB page: https://haydenislandyachtclub.com

Local Area

Laundry: Yes Restaurants: Yes Transportation:

Local Marine Services

Name: Phone: Pump-Out: Yes Fuel: Yes Haul-Out: Yes VHF Channel: Chandlery: Yes Other Information:

Moorage

Moorage is with: Marina

GPS: 45° 36.459' N 122° 40.548' W

Location: Can arrange reciprocal at any of the Columbia Crossings marinas - Jantzen, Hayden, & Tomahawk Bays.

Dockage:

Restricted Dates:

Boater's Contact: Marina / Don Read

Contact Phone: 503-283-2444 / 503-816-8000

Time Limit: 1 night. Can arrange reciprocal at any Columbia Crossings marina - Jantzen, Hayden, Tomahawk Bays.

Rafting: Allowed

Terms: Can arrange reciprocal at any Columbia Crossings marina - Jantzen, Hayden, Tomahawk Bays.

Facility Comments:

Power: 30A WiFi: No Water on dock: Yes Restrooms Yes Showers: Yes Alternative Mooring Options: None Alternative Mooring Notes:

Portland Yacht Club

1241 NE Marine Dive Portland, OR 97211 USA

Region: Portland Area OR USA



Club Information

<u>Commodore</u>

Dave Simonson

Club Contact

Phone: 503-285-1922 Office

Email: admin@portlandyc.com

WEB page: https://www.portlandyc.com

Club House

Hours: The Clubhouse is open Mon/Tues/Thurs/Fri/Sat 0800-2000 Wed 0800-1900 Sun 0900-1800. Office hours weekdays 0900-1700.

Comments: Bar & Dining room. Ice. Sat. Lunch & BBQ/cookout every other Fri. night.

Local Area

Laundry: No Restaurants: Restaurants, groceries, & shopping a dinghy ride away.

Transportation: Taxi & rental car available.

Local Marine Services

Name: Sells Marine

Phone: (503) 285-3838

Pump-Out: Yes

Fuel: Yes

Haul-Out: Yes

VHF Channel: none

Chandlery: No

Other Information: Pump-out between M & N. (members, reciprocals only) Chandlery at Sexton's across the channel on Tomahawk island.

Moorage

Moorage is with: Yacht Club GPS: 45° 36.043' N 122° 39.114' W

Location: Mile #104 - Portland Harbor North

Dockage: Max. 10 boats with 60' max. length.

Restricted Dates:

Boater's Contact: Office / Reservations

Contact Phone: 503-285-1922 / 503-735-0632

Time Limit: 3 nights (10 days/any 60 day period). \$10/day after.

Rafting: Not Allowed

Terms: Reservations: Call YC office or office@portlandyc.com

Facility Comments: Dropbox. Key card \$50 deposit. Laundry a dinghy ride away to Jantzen Bay.

Power: 30A,50A

WiFi: No

Water on dock: Yes

Restrooms Yes

Showers: Yes

Alternative Mooring Options: Anchorage

Alternative Mooring Notes: Channel in front of club house. 15-25 feet of water.



Rose City Yacht Club

Region: Portland Area OR USA

3737 NE Marine Drive Portland, OR 97211 USA



Club Information

Commodore Dave Reilly cascadetamera@gmail.com 503-347-5464

Club Contact Phone: 503-282-2049 Email: WEB page: https://rosecityyachtclub.org

Club House

Hours: day time, need key other hours **Comments:** Full kitchen, bathrooms, & trading library. Join in social events or meetings.

Local Area

Laundry: No

Restaurants: Salty's fine dining adjacent to moorage. The Sextant Bar and Galley. The Deck.

Transportation: Bus within walking distance. Or Taxi service.

Local Marine Services

Name: Schooner Creek Boat Works

Phone: 503-735-0569

Pump-Out: No

Fuel: No

Haul-Out: Yes

VHF Channel:

Chandlery: Yes

Other Information: Fuel, Pump-Out, & maintenance available at Donaldson's Marina next to RCYC. Rogers Marine for electronic issues.

Moorage

Moorage is with: Yacht Club GPS: 45° 36.084' N 122° 37.576' W Location: RCYC docks on Columbia River - Mile # ____. West of the I-205 Bridge. Dockage: 500' guest dock. **Restricted Dates:** Boater's Contact: Loren Beach - Port Captain Contact Phone: 503-244-0004 Time Limit: Up to 1 week Rafting: Not Allowed Terms: Contact before arrive. No power except in slips. Facility Comments: See clubhouse info. Power: 30A WiFi: Yes Water on dock: Yes Restrooms Yes Showers: Yes Alternative Mooring Options: None

Tyee Yacht Club - Portland

2929 NE Marine Drive Portland, OR 97211 USA Region: Portland Area OR USA



Club Information

Commodore Ken Brown 503-913-5092

<u>Club Contact</u> Phone: 503-284-4772 Email:

WEB page: https://http://www.tyeeyc.com/

<u>Club House</u> Hours: Comments: Kitchen facilities available.

Local Area

Laundry: No

Restaurants: Sextant's Bar & Galley & Salty's Restaurant within walking distance. Safeway & shopping mall near. **Transportation:** Transportation to shops can be arranged.

Local Marine Services

Name: Phone: Pump-Out: Yes Fuel: Yes Haul-Out: Yes VHF Channel: Chandlery: Yes

Other Information: Fuel dock on Row 5. Rogers Marine Electronics, various mechanical shops near. Dry dock.

Moorage

Moorage is with: Yacht Club GPS: 45° 36' 075" N 122° 37' 972" W Location: Hayden Island (East) Portland - Mile # of Columbia River. Dockage: 100' at clubhouse & 50' each Rows 1, 2, 3, 4. **Restricted Dates:** Boater's Contact: Caretaker Vern Canfield Contact Phone: 503-654-9000 or 503-284-4772 Time Limit: 72 hours Rafting: Not Allowed Terms: Clubhouse dock. Facility Comments: Outdoor BBQ, Cocktail Ice, & electricity free. Power: 30A WiFi: No Water on dock: Yes Restrooms Yes Showers: Yes Alternative Mooring Options: None **Alternative Mooring Notes:**



Willamette Sailing Club

Region: Portland Area OR USA

P.O. Box 69385 — 6336 S.W. Beaver Avenue Portland, OR 97239 USA



Club Information

Commodore Mark Sandifer commodore@willamettesailingclub.com Club Contact Phone: 503-246-5345 Email: office@willamettesailingclub.com WEB page: https://http://www.willamettesailingclub.com/

<u>Club House</u> Hours: varies Comments: Floating Clubhouse

Local Area

Laundry: No Restaurants: No Transportation: on bus route- 10 mins from downtown

Local Marine Services

Name: Phone: Pump-Out: No Fuel: No Haul-Out: No VHF Channel: none Chandlery: No Other Information: No

Moorage

Moorage is with: Yacht Club GPS: 45° 28.71' N 122° 40.19' W Location: contact info Dockage: call office for assignment **Restricted Dates:** Boater's Contact: David Valentine Contact Phone: 503-246-5345 Time Limit: Up to two weeks Rafting: Not Allowed Terms: acceptable location to place boats without assigned moorage is the South side of the launching ramp. **Facility Comments:** Power: None WiFi: No Water on dock: No Restrooms Yes Showers: Yes

Alternative Mooring Options: None



Willamette Yacht Club

Region: Portland Area OR USA

1521 N. Janzen Beach #199 — 1111 NE Tomahawk Island Dr. Portland, OR 97217 USA



Club Information

Commodore Drew Roberts

503-307-7472

Club Contact

Phone: Austin Mack 503-690-0804 / 503-307-7472 Drew Roberts

Email: wycfltcapt@msn.com - Garry Bishop

WEB page: https://http://www.willametteyc.org

Club House

Hours: Comments: Located on "K" row.

Local Area

Laundry: Yes Restaurants: No Transportation:

Local Marine Services

Name: Phone: Pump-Out: Yes Fuel: Yes Haul-Out: Yes VHF Channel: none monitored. Chandlery: Yes Other Information: Fuel, Haul-out, and Chandlery are near.

Moorage

Moorage is with: Marina GPS: 45° 36.34' N 122° 39.47' W Location: Columbia Crossings @ Tomahawk Bay Marina - 2 miles upriver from I-5 bridge. Dockage: "L" Dock **Restricted Dates:** Boater's Contact: Harbormaster Contact Phone: 971-255-8055 Time Limit: 1 week Rafting: Allowed Terms: nominal charge / night **Facility Comments:** Power: 30A WiFi: Yes Water on dock: Yes Restrooms Yes Showers: Yes Alternative Mooring Options: Anchorage Alternative Mooring Notes: Poor holding since anchorage if Columbia R.

Cathlamet Yacht Club

P.O. Box 665 Cathlamet, WA 98612 USA **Region:** Columbia River WA USA



Club Information

Commodore Allen Bennett

allenbennett@centurytel.net 360-849-4424

Club Contact

Phone: See website first for contacts or 360-849-4438 Chuck Norton

Email: cathlametyachtclub@gmail.com

WEB page: https://cathlametyachtclub.org

Local Area

Laundry: Yes

Restaurants: Yes. Full grocery, liquor, hardware, restaurants & other services avail. in Cathlamet.

Transportation:

Local Marine Services

Name: Phone: Pump-Out: Yes Fuel: Yes Haul-Out: No VHF Channel: 16 or 68 Chandlery: No Other Information: rental cabins, yurts and RV hookups at

Other Information: rental cabins, yurts and RV hookups at the marina

Moorage

Moorage is with: Marina GPS: 46° 12.35' N 123° 23.20' W Location: Columbia River - Mile #38 (26 miles from Columbia R Bar) Dockage: Lots of room **Restricted Dates:** Boater's Contact: Jackie Lea Contact Phone: 360-795-3501 Time Limit: 1 night / 2 weeks. FCFS. Rafting: Allowed Terms: Double slips and side ties - cleats. Pay for power. Some 50A also available. **Facility Comments:** Power: 30A WiFi: Yes Water on dock: Yes Restrooms Yes Showers: Yes Alternative Mooring Options: None **Alternative Mooring Notes:**



Clover Island Yacht Club

104 Clover Island Dr. - Suite 101 Kennewick, WA 99336-0207 USA Region: Columbia River WA USA



Club Information

Commodore

Dan Bunn

Club Contact

Phone: 509-586-9656

Email: ci.yachtclub@gmail.com

WEB page: https://www.cloverislandyachtclub.com

Club House

Hours:

Comments: Kitchen & Phone - Friday night BBQ - bring main + side dish to share & BYOB.

Local Area

Laundry: Yes

Restaurants: Cedars Restaurant, Hubby's Pizza, Crow's Nest at Clover Island Inn, Ice Harbor Brewery, Round Table Pizza, PIzza Hut.

Transportation:

Local Marine Services

Name:

Phone:

Pump-Out: Yes

Fuel: Yes

Haul-Out: Yes

VHF Channel:

Chandlery: No

Other Information: Marine Repair at Metz Marine 509-539-0632 / Haul out at Port of Kennewick 509-585-4684 / Pump out on fuel dock.

Moorage

Moorage is with: Yacht Club GPS: 46° 12.95' N 119° 06.69' W

Location: Columbia River - Mile # 285 (Tri Cities, WA) - 3 miles upriver from the mouth of the Snake R.

Dockage: 240' total (120' max boat length if available)

Restricted Dates:

Boater's Contact: Roy Jeffrey - Dock Trustee

Contact Phone: 509-205-9580

Time Limit: 3 days

Rafting: Not Allowed

Terms: SW side of Clover Island on Columbia R. Go around boat houses to far NE end. Tie up Guest Dock & register.

Facility Comments: Get Gate/Clubhouse key from Trustee. Ice & Garbage.

Power: 30A

WiFi: Yes

Water on dock: Yes

Restrooms Yes

Showers: Yes

Alternative Mooring Options: Marina

Alternative Mooring Notes:

www.portofkennewick.org/marina.html



Yakima Valley Boat Club

P.O. Box 10565 — (Rimrock Lake, WA) Yakima, WA 98909 USA Region: Other WA USA



Club Information

Commodore

Gene Luisi

erluisi@yahoo.co

Club Contact

Phone: 509.823.7710

Email: difalcod@yahoo.com

WEB page: https://http://www.yakimavalleyboatclub.org

Club House

Hours: Quiet hours observed 10 PM to 8 AM. **Comments:** Our Club Property is on Rimrock Lake, north of the Bear Cove Cabins, in the Wenachee national Forest. Call in advance for directions and gate combination.

Local Area

Laundry: No

Restaurants: The Cove Resort & Rimrock Resort have RV camping, Cabin rental, boat launch, & moorage. Rimrock has boat rentals & groceries (Thr - Mon.)

Transportation: N/A

Local Marine Services

Name:

Phone:

Pump-Out: No

Fuel: Yes

Haul-Out: No

VHF Channel:

Chandlery: No

Other Information: Fuel available at Rimrock Resort across lake Thursday - Monday, or in emergency.

Moorage

Moorage is with: Yacht Club

GPS: 46 ° 38.121' N 121 ° 10.150' W

Location: Rimrock Lake: a beautiful place to boat, camp, fish, swim, water ski, hike, bike, sail, and to watch your children gain outdoor experiences as they grow up. Summer memories that last a life time.

Dockage: Moorage available summer months only. Google map may show photo taken in the winter when our docks are on the beach. See our website for summer photos.

Restricted Dates: Rimrock Lake is seasonal. Our season is generally May through August, but this is dependent upon the water level of the lake.

Boater's Contact: Dockmaster, Lisa Griffith

Contact Phone: 509-966-7133

Time Limit:

Rafting: Allowed

Terms: Tie up in any slip not marked reserved. Check-in with dockmaster or any member present.

Facility Comments: Docks, Swiming, Fishing, Picnic shelter & Picnic tables, Horsehoes, Fire-pits & Firewood, Rustic Restrooms, Tent sites, Free parking outside gate (No RVs), The USFS restricts parking to 14 days.

Power: None

WiFi: No

Water on dock: No

Restrooms Yes

Showers: No

Alternative Mooring Options: None

Alternative Mooring Notes: Anchor in our cove off our docks (trip line recommended) Marinas nearby. No campers or motor homes but sites are available nearby.



Waikiki Yacht Club

1599 Ala Moana Blvd Honolulu, HI 96814 USA Region: Hawaii HI USA



Club Information

Commodore Jim Ewing Club Contact Phone: 808-955-4405 Email: wyc@waikikiyachtclub.com WEB page: https://waikikiyachtclub.com

<u>Club House</u> Hours: Comments:

Local Area

Laundry: No

Restaurants: Yes. Walk to Waikiki Beach & Ala Moana Shopping Center and Beach Park.

Transportation:

Local Marine Services

Name: Phone: Pump-Out: No Fuel: Yes Haul-Out: No VHF Channel: Chandlery: No

Other Information: West Marine in town (not within walking distance).

Moorage

Moorage is with: Yacht Club GPS: 21° 17.197' N 157° 50.597' W Location: Honolulu, Hawaii - near Waikiki Beach Dockage: Guest docks available for vessels from 20 feet to 155 feet. **Restricted Dates:** Boater's Contact: Port Captain Jerry Mount Contact Phone: 808-294-8756 Time Limit: Slip fees for visiting vachts range between \$1.00/foot to \$1.50/foot. There is a charge for electricity. Rafting: Terms: Advance reservations required. (\$1.00 - \$1.50/ft.) **Facility Comments:** Power: 50A WiFi: Yes Water on dock: Yes Restrooms Yes Showers: Yes Alternative Mooring Options: None